

Ocean Grove to Port Authority via PNC

Get The App

The 200 bus line (Ocean Grove to Port Authority via PNC) has 6 routes. For regular weekdays, their operation hours are:

(1) Ocean Grove to Port Authority via PNC: 6:30 AM(2) Point Pleasant to Port Authority Coastliner via PNC, Cheesequake: 6:18 AM(3) Point Pleasant to Port Authority via Route 35, PNC, Cheesequake--No Cookman stop: 5:03 AM(4) Port Authority to Ocean Grove via PNC: 5:00 PM - 6:30 PM(5) Port Authority to Point Pleasant Coastliner via PNC, Cheesequake: 5:30 PM(6) Port Authority to Point Pleasant via PNC, Cheesequake: 4:15 PM Use the Moovit App to find the closest 200 bus station near you and find out when is the next 200 bus arriving.

Direction: Ocean Grove to Port Authority via PNC

68 stops

VIEW LINE SCHEDULE

Ocean Grove (Northbound)

Asbury Park Transportation Center

Asbury Park - Cookman Ave @ Grand Ave (Northbound)

Asbury Park - Cookman Ave @ Heck Ave (Northbound)

Asbury Park - Cookman Ave @ Wesley Lake Drive (Northbound)

Asbury Park - Cookman Ave @ Kingsley St (Northbound)

Asbury Park - Kingsley St @ 4th Ave (Northbound)

Asbury Park - Kingsley St @ Sixth Ave (Northbound)

Asbury Park - Kingsley St @ 8th Ave (Northbound)

Loch Arbour - Ocean Ave @ Allen Ave (Northbound)

Deal - Ocean Ave @ Neptune Ave (Northbound)

Deal - Ocean Ave @ Deal Esplanade (Northbound)

Deal - Ocean Ave @ Roseld Ave (Northbound)

200 bus Time Schedule

Ocean Grove to Port Authority via PNC Route Timetable:

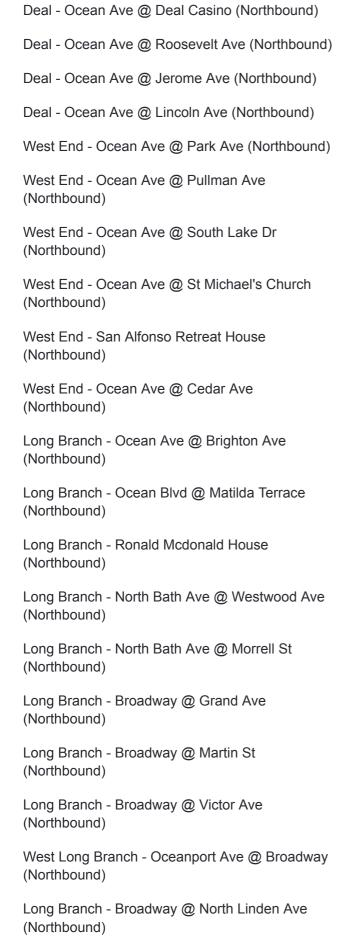
| Sunday | Not Operational |
|-----------|-----------------|
| Monday | 6:30 AM |
| Tuesday | 6:30 AM |
| Wednesday | 6:30 AM |
| Thursday | 6:30 AM |
| Friday | 6:30 AM |
| Saturday | Not Operational |

200 bus Info

Direction: Ocean Grove to Port Authority via PNC

Stops: 68

Trip Duration: 130 min



West Long Branch - Broadway @ Locust Ave

West Long Branch - Broadway @ Rt 36

West Long Branch - Rt-36 @ Broadway

(Northbound)

(Northbound)

(Northbound)



| Oceanport (Northbound) |
|--|
| Oceanport - Wolfhill Ave (Northbound) |
| Eatontown - Eatontown Blvd @ Monmouth Rd (Northbound) |
| Eatontown - Board St @ College Ave (Northbound) |
| Eatontown - White St (Northbound) |
| Eatontown - Rt 35 @ Lewis St (Northbound) |
| Fort Monmouth (Main Gate) (Northbound) |
| Shrewsbury - Rt 35 @ Shrewsbury Ave (Northbound) |
| Shrewsbury (Northbound) |
| Shrewsbury - Avenue at the Common (Northbound) |
| Shrewsbury - Broad St @ Sycamore Ave (Northbound) |
| Shrewsbury - Rt-35 @ White St (Northbound) |
| Shrewsbury - Rt-35 @ Meadow Dr (Northbound) |
| Shrewsbury - Rt-35 @ White Rd (Northbound) |
| Red Bank - Newman Springs Road (Northbound) |
| Red Bank - Broad St @ Pinckney Rd (Northbound) |
| Red Bank - Broad St @ Bergen Pl (Northbound) |
| Red Bank - Broad St @ Harding Rd (Northbound) |
| Red Bank - Monmouth St @ Broad St (Northbound) |
| Red Bank - Monmouth St @ Drummond PI (Northbound) |
| Monmouth Street 185 |
| Red Bank - Shrewsbury Ave @ West Leonard St (Northbound) |
| Red Bank - Shrewsbury Ave @ West Bergen PI (Northbound) |
| Red Bank - Shrewsbury Ave @ Westside Ave (Northbound) |
| Red Bank - Newman Springs Rd @ Clinton Pl (Northbound) |
| Red Bank - Newman Springs Rd @ Clifford PI (Northbound) |

Red Bank - Newman Springs Rd @ Munson St (Northbound)

Lincroft - Newman Springs Rd @ Half Mile Rd (Northbound)

Lincroft Park & Ride, Gsp Exit 109

PNC Bank Arts Center

Cheesequake Park and Ride (Northbound)

Port Authority Bus Terminal

Direction: Point Pleasant to Port Authority Coastliner via PNC, Cheesequake

32 stops
<u>VIEW LINE SCHEDULE</u>

Point Pleasant

Point Pleasant Beach - Rt-35 @ McLean Ave (Northbound)

Point Pleasant Beach - Rt-35 @ Holly Ave (Northbound)

Brielle - Union Ave @ Union Lane (Northbound)

Brielle - Rt-71 @ Harris Ave (Northbound)

Brielle - Rt-71 @ Fisk Ave (Northbound)

Manasquan - Rt-71 @ Morris Ave (Northbound)

Manasquan - Rt-71 @ Virginia Ave (Northbound)

Manasquan - Taylor Ave @ Main St (Northbound)

Manasquan - Rt-71 @ Stockton Lake Blvd (Northbound)

Manasquan - Rt-71 @ Blakey Ave (Northbound)

Sea Girt - Rt 71 @ Sea Girt Ave (Northbound)

Sea Girt - Washington Blvd @ 5th Ave (Northbound)

Sea Girt - Washington Blvd @ 4th Ave (Northbound)

Sea Girt - Beacon Blvd (Northbound)

Spring Lake - Pennsylvania (Northbound)

Spring Lake - 3rd Ave @ Morris Ave (Northbound)

Spring Lake - 3rd Ave @ Newark Ave (Northbound)

200 bus Time Schedule

Point Pleasant to Port Authority Coastliner via PNC, Cheesequake Route Timetable:

| Sunday | Not Operational |
|-----------|-----------------|
| Monday | 6:18 AM |
| Tuesday | 6:18 AM |
| Wednesday | 6:18 AM |
| Thursday | 6:18 AM |
| Friday | 6:18 AM |
| Saturday | Not Operational |

200 bus Info

Direction: Point Pleasant to Port Authority

Coastliner via PNC, Cheesequake

Stops: 32

Trip Duration: 109 min

Spring Lake - 3rd Ave @ Ludlow Ave (Northbound)

Spring Lake - Ludlow Ave @ 5th Ave (Northbound)

Spring Lake - Ludlow Ave @ Rt 71 (Northbound)

Spring Lake Heights - Allaire Rd @ Windsor Terrace (Northbound)

Spring Lake Heights - Allaire Rd @ Robertson Park (Northbound)

Spring Lake Heights - Allaire Rd @ Old Mill Rd (Northbound)

Wall Township - Allaire Rd @ Wholefoods (Northbound)

Wall Township - Allaire Rd @ Baileys Corner Rd (Northbound)

Wall Township - Allaire Rd @ Campbell Rd (Northbound)

Monmouth Park and Ride (Northbound)

Lincroft Park & Ride, Gsp Exit 109

PNC Bank Arts Center

Cheesequake Park and Ride (Northbound)

Port Authority Bus Terminal

Direction: Point Pleasant to Port Authority via Route 35, PNC, Cheesequake--No Cookman stop

83 stops
<u>VIEW LINE SCHEDULE</u>

Point Pleasant

Point Pleasant Beach - Rt-35 @ McLean Ave (Northbound)

Point Pleasant Beach - Rt-35 @ Holly Ave (Northbound)

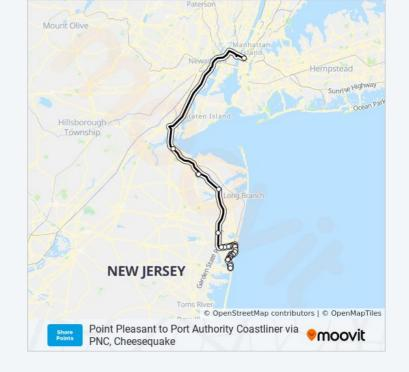
Brielle - Union Ave @ Union Lane (Northbound)

Brielle - Rt-71 @ Harris Ave (Northbound)

Brielle - Rt-71 @ Fisk Ave (Northbound)

Manasquan - Rt-71 @ Morris Ave (Northbound)

Manasquan - Rt-71 @ Virginia Ave (Northbound)



200 bus Time Schedule

Point Pleasant to Port Authority via Route 35, PNC, Cheesequake--No Cookman stop Route Timetable:

| Sunday | Not Operational |
|-----------|-----------------|
| Monday | 5:03 AM |
| Tuesday | 5:03 AM |
| Wednesday | 5:03 AM |
| Thursday | 5:03 AM |
| Friday | 5:03 AM |
| Saturday | Not Operational |

200 bus Info

Direction: Point Pleasant to Port Authority via Route

35, PNC, Cheesequake--No Cookman stop

Stops: 83

Trip Duration: 144 min

Manasquan - Taylor Ave @ Main St (Northbound) Manasquan - Rt-71 @ Stockton Lake Blvd (Northbound) Manasquan - Rt-71 @ Blakey Ave (Northbound) Sea Girt - Rt 71 @ Sea Girt Ave (Northbound) Sea Girt - Washington Blvd @ 5th Ave (Northbound) Sea Girt - Washington Blvd @ 4th Ave (Northbound) Sea Girt - Beacon Blvd (Northbound) Spring Lake - Pennsylvania (Northbound) Spring Lake - 3rd Ave @ Morris Ave (Northbound) Spring Lake - 3rd Ave @ Newark Ave (Northbound) Spring Lake - 3rd Ave @ Ludlow Ave (Northbound) Spring Lake - 3rd Ave @ Pitney Ave (Northbound) Lake Como - Main St @ 20th Ave (Northbound) Lake Como - Main St @ 18th Ave (Northbound) Main Street 1605 Main Street 1500 Belmar - Rt-71 @ 13th Ave (Northbound) Belmar - Main St @ 10th Ave (Northbound) Belmar - Rt-71 @ 8th Ave (Northbound) Belmar - Rt-71 @ 6th Ave (Northbound) Avon-By-The-Sea - Main St @ Jefferson Ave (Northbound) Main St At Garfield Ave Avon Avon-By-The-Sea - Rt-71 @ Woodland Ave (Northbound)

Avon-By-The-Sea - Rt-71 @ Lakeside Ave

Bradley Beach - Main St @ Evergreen Ave

(Northbound)

(Northbound)

Main St at Brinley Ave



| Bradley Beach - Main St @ Ocean Park Ave (Northbound) |
|--|
| Ocean Grove (Northbound) |
| Asbury Park Transportation Center |
| Asbury Park - Main St @ Asbury Ave (Northbound) |
| Asbury Park - Asbury Ave @ Langford St (Northbound) |
| Asbury Park - Asbury Ave @ Comstock St (Northbound) |
| Asbury Park - Asbury Ave @ Central Ave (Northbound) |
| Asbury Park - Asbury Ave @ Ridge Ave (Northbound) |
| Neptune - Asbury Ave @ Whitesville Rd (Northbound) |
| Neptune - Asbury Ave @ Anelve Ave (Northbound) |
| Ocean Township - Asbury Ave @ Overbrook Ave (Northbound) |
| Ocean Township - Rt-35 @ Doris Ave (Northbound) |
| Ocean Township - Rt-35 @ Franklin Ave (Northbound) |
| Ocean Township - Rt-35 @ Deal Rd (Northbound) |
| Ocean Township - Rt-35 @ W Park Ave (Northbound) |
| Eatontown - Rt-35 @ Industrial Way (Northbound) |
| Eatontown - Rt-35 @ Burns PI (Northbound) |
| Eatontown - Rt-35 @ Wyckoff Rd (Northbound) |
| Eatontown - Rt-35 @ Clinton Ave (Northbound) |
| Eatontown - Rt 35 @ Lewis St (Northbound) |
| Eatontown - Rt-35 @ Throckmorton Ave (Northbound) |
| Fort Monmouth (Main Gate) (Northbound) |
| Shrewsbury - Rt 35 @ Shrewsbury Ave (Northbound) |
| Shrewsbury (Northbound) |

Shrewsbury - Avenue at the Common (Northbound) Shrewsbury - Broad St @ Sycamore Ave (Northbound) Shrewsbury - Rt-35 @ White St (Northbound) Shrewsbury - Rt-35 @ Meadow Dr (Northbound) Shrewsbury - Rt-35 @ White Rd (Northbound) Red Bank - Newman Springs Road (Northbound) Red Bank - Broad St @ Pinckney Rd (Northbound) Red Bank - Broad St @ Bergen PI (Northbound) Red Bank - Broad St @ Harding Rd (Northbound) Red Bank - Monmouth St @ Broad St (Northbound) Red Bank - Monmouth St @ Drummond Pl (Northbound) Monmouth Street 185 Red Bank - Shrewsbury Ave @ West Leonard St (Northbound) Red Bank - Shrewsbury Ave @ West Bergen Pl (Northbound) Red Bank - Shrewsbury Ave @ Westside Ave (Northbound) Red Bank - Newman Springs Rd @ Clinton Pl (Northbound) Red Bank - Newman Springs Rd @ Clifford Pl (Northbound) Red Bank - Newman Springs Rd @ Munson St (Northbound) Lincroft - Newman Springs Rd @ Half Mile Rd (Northbound) Lincroft Park & Ride, Gsp Exit 109 PNC Bank Arts Center Cheesequake Park and Ride (Northbound) Port Authority Bus Terminal PNC Bank Arts Center

| 65 stops | |
|------------------|-----------------|
| VIEW LINE | <u>SCHEDULE</u> |

Port Authority Bus Terminal

Cheesequake Park and Ride (Southbound)

PNC Bank Arts Center

Lincroft Park & Ride, Gsp Exit 109

Red Bank - Newman Springs Rd @ Hance Ave (Southbound)

Red Bank - Newman Springs Rd @ Steven Ave (Southbound)

Red Bank - Newman Springs Rd @ Clinton Pl (Southbound)

Red Bank - Shrewsbury Ave @ Westside Ave (Southbound)

Red Bank - Shrewsbury Ave @ Bergen Pl (Southbound)

Red Bank - Shrewsbury Ave @ C@Herine St (Southbound)

Red Bank Rail Road Station (Southbound)

Red Bank - Monmouth St @ Drummond Pl (Southbound)

Red Bank - Broad St @ Reckless Pl (Southbound)

Red Bank - Broad St @ Bergen PI (Southbound)

Red Bank - Broad St @ Wikoff PI (Southbound)

Red Bank - Newman Springs Road (Southbound)

Shrewsbury - Rt-35 @ Thomas Ave (Southbound)

Shrewsbury - Rt-35 @ Meadow Dr (Southbound)

Shrewsbury - Rt-35 @ Obre PI (Southbound)

Shrewsbury - Broad St @ Sycamore Ave (Southbound)

Main & Thornbrooke

Shrewsbury (Southbound)

Shrewsbury - Rt 35 @ Shrewsbury Ave (Southbound)

Fort Monmouth (Main Gate)

Eatontown - Rt-35 @ Lewis St (Southbound)

| Timetable: | |
|------------|-------------------|
| Sunday | Not Operational |
| Monday | 5:00 PM - 6:30 PM |
| Tuesday | 5:00 PM - 6:30 PM |
| Wednesday | 5:00 PM - 6:30 PM |
| Thursday | 5:00 PM - 6:30 PM |
| Friday | 5:00 PM - 6:30 PM |
| Saturday | Not Operational |


Port Authority to Ocean Grove via PNC Route

200 bus Info

Direction: Port Authority to Ocean Grove via PNC

Stops: 65

Trip Duration: 101 min



| Eatontown - Lewis St @ Rt 35 (Southbound) |
|--|
| Eatontown - Rt 71 @ Rt 35 (Southbound) |
| Eatontown - Board St @ Cliffwood Ave (Northbound) |
| Eatontown - Eatontown Blvd @ Monmouth Rd (Southbound) |
| Oceanport - Wolfhill Ave (Southbound) |
| Oceanport - Broadway @ Rt 36 (Southbound) |
| West Long Branch - Broadway @ Locust Ave (Southbound) |
| Long Branch - Broadway @ Linden Ave (Southbound) |
| Long Branch - Broadway @ Oakwood Ave (Southbound) |
| Long Branch - Broadway @ Howland Pl (Southbound) |
| Long Branch - Broadway @ Norwood Ave (Southbound) |
| Long Branch - North Bath Ave @ Morrell St (Southbound) |
| Long Branch - North Bath Ave @ Westwood Ave (Southbound) |
| Long Branch - Ronald Mcdonald House (Southbound) |
| Long Branch - Ocean Blvd @ Matilda Terrace (Southbound) |
| Long Branch - Ocean Ave @ Brighton Ave (Southbound) |
| West End - Ocean Ave @ Cedar Ave (Southbound) |
| West End - Wertheim Place (Southbound) |
| West End - Ocean Ave @ St Michael's Church (Southbound) |
| West End - Ocean Ave @ South Lake Dr (Southbound) |
| West End - Ocean Ave @ Pullman Ave (Southbound) |
| West End - Ocean Ave @ Park Ave (Southbound) |
| West End - Ocean Ave @ Lincoln Ave (Southbound) |

Deal - Ocean Ave @ Jerome Ave (Southbound) Deal - Ocean Ave @ Roosevelt Ave (Southbound) Deal - Ocean Ave @ Deal Casino (Southbound) Deal - Ocean Ave @ Roseld Ave (Southbound) Deal - Ocean Ave @ Deal Esplanade (Southbound) Deal - Ocean Ave @ Neptune Ave (Southbound) Loch Arbour - Ocean Ave @ Allen Ave (Southbound) Asbury Park - Kingsley St @ 8th Ave (Southbound) Kingsley St at Sunset Ave Asbury Park - Kingsley St @ 4th Ave (Southbound) Asbury Park - Kingsley St @ Second Ave (Southbound) Asbury Park - Cookman Ave @ Asbury Ave (Southbound) Asbury Park - Cookman Ave @ Heck St (Southbound) Cookman & Grand Asbury Park - Cookman Ave @ Emory St (Southbound) Asbury Park Transportation Center

200 bus Time Schedule

Port Authority to Point Pleasant Coastliner via PNC, Cheesequake Route Timetable:

| Sunday | Not Operational |
|-----------|-----------------|
| Monday | 5:30 PM |
| Tuesday | 5:30 PM |
| Wednesday | 5:30 PM |
| Thursday | 5:30 PM |
| Friday | 5:30 PM |
| Saturday | Not Operational |

Direction: Port Authority to Point Pleasant Coastliner via PNC, Cheesequake

32 stops
<u>VIEW LINE SCHEDULE</u>

Port Authority Bus Terminal

Ocean Grove (Southbound)

Cheesequake Park and Ride (Southbound)

PNC Bank Arts Center

Lincroft Park & Ride, Gsp Exit 109

Monmouth Park and Ride (Southbound)

Wall Township - Allaire Rd @ Campbell Rd (Southbound)

Wall Township - Allaire Rd @ Baileys Corner Rd (Southbound) Wall Township - Allaire Rd @ Wendy's (Southbound) Spring Lake Heights - Allaire Rd @ Old Mill Rd (Northbound) Spring Lake Heights - Allaire Rd @ Robertson Park (Southbound) Spring Lake Heights - Allaire Rd @ Windsor Terrace (Southbound) Spring Lake - Ludlow Ave @ Rt 71 (Southbound) Spring Lake - Ludlow Ave @ 5th Ave (Southbound) Spring Lake - 3rd Ave @ Brighton Ave (Southbound) Spring Lake - 3rd Ave @ Morris Ave (Southbound) Spring Lake - Pennsylvania (Southbound) Sea Girt - Beacon Blvd (Southbound) Sea Girt - Washington Blvd @ 4th Ave (Southbound) Sea Girt - Washington Blvd @ 5th Ave (Southbound) Manasquan - Rt-71 @ Blakey Ave (Southbound) Manasquan - Rt-71 @ Stockton Lake Blvd (Southbound) Manasquan - Taylor Ave @ Main St (Southbound) Manasquan - Rt-71 @ Virginia Ave (Southbound) Manasquan - Rt-71 @ Morris Ave (Southbound) Loch Arbour - Rt-71 @ Park Ave (Southbound) Brielle - Rt-71 @ Borrie Ave (Southbound) Brielle - Rt-71 @ Bradley Ave (Southbound) Brielle - Union Ave @ Union Lane (Southbound)

Point Pleasant Beach - Rt-35 @ Cedar Ave

Point Pleasant Beach - Rt-35 @ McLean Ave

Point Pleasant Beach - Rt-35 @ McLean Ave

(Southbound)

(Southbound)

(Southbound)

Point Pleasant

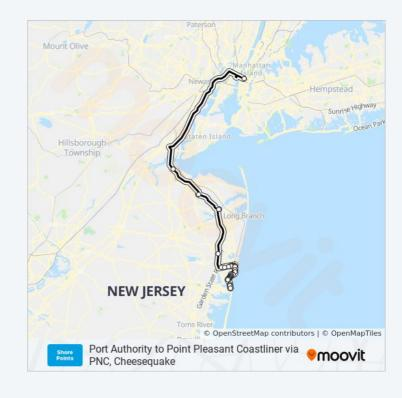
200 bus Info

Direction: Port Authority to Point Pleasant

Coastliner via PNC, Cheesequake

Stops: 32

Trip Duration: 107 min



Direction: Port Authority to Point Pleasant via PNC, Cheesequake

102 stops
<u>VIEW LINE SCHEDULE</u>

Port Authority Bus Terminal

Cheesequake Park and Ride (Southbound)

PNC Bank Arts Center

Lincroft Park & Ride, Gsp Exit 109

Red Bank - Newman Springs Rd @ Hance Ave (Southbound)

Red Bank - Newman Springs Rd @ Steven Ave (Southbound)

Red Bank - Newman Springs Rd @ Clinton Pl (Southbound)

Red Bank - Shrewsbury Ave @ Westside Ave (Southbound)

Red Bank - Shrewsbury Ave @ Bergen Pl (Southbound)

Red Bank - Shrewsbury Ave @ C@Herine St (Southbound)

Red Bank Rail Road Station (Southbound)

Red Bank - Monmouth St @ Drummond Pl (Southbound)

Red Bank - Broad St @ Reckless Pl (Southbound)

Red Bank - Broad St @ Bergen PI (Southbound)

Red Bank - Broad St @ Wikoff PI (Southbound)

Red Bank - Newman Springs Road (Southbound)

Shrewsbury - Rt-35 @ Thomas Ave (Southbound)

Shrewsbury - Rt-35 @ Meadow Dr (Southbound)

Shrewsbury - Rt-35 @ Obre Pl (Southbound)

Shrewsbury - Broad St @ Sycamore Ave (Southbound)

Main & Thornbrooke

Shrewsbury (Southbound)

Shrewsbury - Rt 35 @ Shrewsbury Ave

200 bus Time Schedule

Port Authority to Point Pleasant via PNC, Cheesequake Route Timetable:

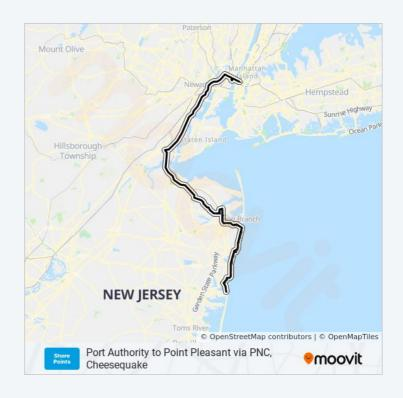
| Sunday | Not Operational |
|-----------|-----------------|
| Monday | 4:15 PM |
| Tuesday | 4:15 PM |
| Wednesday | 4:15 PM |
| Thursday | 4:15 PM |
| Friday | Not Operational |
| Saturday | Not Operational |

200 bus Info

Direction: Port Authority to Point Pleasant via PNC,

Cheesequake **Stops:** 102

Trip Duration: 141 min



| (Southbound) |
|--|
| Fort Monmouth (Main Gate) |
| Eatontown - Rt-35 @ Lewis St (Southbound) |
| Eatontown - Lewis St @ Rt 35 (Southbound) |
| Eatontown - Rt 71 @ Rt 35 (Southbound) |
| Eatontown - Board St @ Cliffwood Ave (Northbound) |
| Eatontown - Eatontown Blvd @ Monmouth Rd (Southbound) |
| Oceanport - Wolfhill Ave (Southbound) |
| Oceanport - Broadway @ Rt 36 (Southbound) |
| West Long Branch - Broadway @ Locust Ave (Southbound) |
| Long Branch - Broadway @ Linden Ave (Southbound) |
| Long Branch - Broadway @ Oakwood Ave (Southbound) |
| Long Branch - Broadway @ Howland Pl (Southbound) |
| Long Branch - Broadway @ Norwood Ave (Southbound) |
| Long Branch - North Bath Ave @ Morrell St (Southbound) |
| Long Branch - North Bath Ave @ Westwood Ave (Southbound) |
| Long Branch - Ronald Mcdonald House (Southbound) |
| Long Branch - Ocean Blvd @ Matilda Terrace (Southbound) |
| Long Branch - Ocean Ave @ Brighton Ave (Southbound) |
| West End - Ocean Ave @ Cedar Ave (Southbound) |
| West End - Wertheim Place (Southbound) |
| West End - Ocean Ave @ St Michael's Church (Southbound) |
| West End - Ocean Ave @ South Lake Dr (Southbound) |
| West End - Ocean Ave @ Pullman Ave (Southbound) |

| West End - Ocean Ave @ Park Ave (Southbound) |
|---|
| West End - Ocean Ave @ Lincoln Ave (Southbound) |
| Deal - Ocean Ave @ Jerome Ave (Southbound) |
| Deal - Ocean Ave @ Roosevelt Ave (Southbound) |
| Deal - Ocean Ave @ Deal Casino (Southbound) |
| Deal - Ocean Ave @ Roseld Ave (Southbound) |
| Deal - Ocean Ave @ Deal Esplanade (Southbound) |
| Deal - Ocean Ave @ Neptune Ave (Southbound) |
| Loch Arbour - Ocean Ave @ Allen Ave (Southbound) |
| Asbury Park - Kingsley St @ 8th Ave (Southbound) |
| Kingsley St at Sunset Ave |
| Asbury Park - Kingsley St @ 4th Ave (Southbound) |
| Asbury Park - Kingsley St @ Second Ave (Southbound) |
| Asbury Park - Cookman Ave @ Asbury Ave (Southbound) |
| Asbury Park - Cookman Ave @ Heck St (Southbound) |
| Cookman & Grand |
| Asbury Park - Cookman Ave @ Emory St (Southbound) |
| Asbury Park Transportation Center |
| Ocean Grove (Southbound) |
| Bradley Beach - Main St @ Ocean Park Ave (Southbound) |
| Bradley Beach - Main St @ Brinley Ave (Southbound) |
| Bradley Beach - Main St @ Fourth Ave (Southbound) |
| Avon-By-The-Sea - Rt-71 @ Field St (Southbound) |
| Avon-By-The-Sea - Main St @ Garfield Ave (Southbound) |

| Rt-71 At Batchelor PI |
|--|
| Avon-By-The-Sea - Main St @ Jefferson Ave (Southbound) |
| Belmar - Rt-71 @ 6th Ave (Southbound) |
| Belmar - Rt-71 @ 8th Ave (Southbound) |
| Belmar - Main St @ 10th Ave (Southbound) |
| Belmar - Rt-71 @ 13th Ave (Southbound) |
| Main Street 1502 |
| Belmar - Main St @ 16th Ave (Southbound) |
| Lake Como - Main St @ 18th Ave (Southbound) |
| Lake Como - Main St @ 20th Ave (Southbound) |
| Lake Como - Main St @ 22nd Ave (Southbound) |
| Spring Lake - 3rd Ave @ Pitney Ave (Southbound) |
| Spring Lake - 3rd Ave @ Ludlow Ave (Southbound) |
| Spring Lake - 3rd Ave @ Brighton Ave (Southbound) |
| Spring Lake - 3rd Ave @ Morris Ave (Southbound) |
| Spring Lake - Pennsylvania (Southbound) |
| Sea Girt - Beacon Blvd (Southbound) |
| Sea Girt - Washington Blvd @ 4th Ave (Southbound) |
| Sea Girt - Washington Blvd @ 5th Ave (Southbound) |
| Manasquan - Rt-71 @ Blakey Ave (Southbound) |
| Manasquan - Rt-71 @ Stockton Lake Blvd (Southbound) |
| Manasquan - Taylor Ave @ Main St (Southbound) |
| Manasquan - Rt-71 @ Virginia Ave (Southbound) |
| Manasquan - Rt-71 @ Morris Ave (Southbound) |
| Loch Arbour - Rt-71 @ Park Ave (Southbound) |
| Brielle - Rt-71 @ Borrie Ave (Southbound) |
| Brielle - Rt-71 @ Bradley Ave (Southbound) |
| Brielle - Union Ave @ Union Lane (Southbound) |
| Point Pleasant Beach - Rt-35 @ Cedar Ave |

(Southbound) Point Pleasant Beach - Rt-35 @ McLean Ave (Southbound) Point Pleasant Beach - Rt-35 @ McLean Ave (Southbound)

200 bus time schedules and route maps are available in an offline PDF at moovitapp.com. Use the Moovit App to see live bus times, train schedule or subway schedule, and step-by-step directions for all public transit in New York - New Jersey.

About Moovit • MaaS Solutions • Supported Countries • **Mooviter Community**

© 2024 Moovit - All Rights Reserved

Point Pleasant

Check Live Arrival Times





