MOOVIT 3A|THREES bus time schedule & line map



Hucknall

Get The App

The 3A|THREES bus line (Hucknall) has 4 routes. For regular weekdays, their operation hours are:

(1) Hucknall: 11:10 PM(2) Mansfield: 5:32 AM - 11:30 PM(3) Nottingham: 4:45 AM - 10:10 PM(4) Sutton In Ashfield: 6:10 PM

Use the Moovit App to find the closest 3A|THREES bus station near you and find out when is the next 3A|THREES bus arriving.

Direction: Hucknall

73 stops

VIEW LINE SCHEDULE

Mansfield Bus Station, Mansfield

Asda, Mansfield

Community Hospital, Mansfield

Moor Lane, Mansfield

Frank Avenue, Mansfield

Hermitage Lane, Mansfield

Bathwood Drive, Mansfield

Kings Mill Lane, Mansfield

Kings Mill Hospital, Sutton In Ashfield

Unwin Road, Sutton Forest Side

Hill Crescent, Sutton Forest Side

Hartington Drive, Sutton Forest Side

Skegby Road, Sutton In Ashfield

Oak Tree Road, Sutton In Ashfield

Stoney Street, Sutton In Ashfield

Outram Street, Sutton In Ashfield

Sutton Bus Station, Sutton In Ashfield

Lammas Road, Sutton In Ashfield

Hack Lane, Sutton In Ashfield

Spring Road, Sutton In Ashfield

High Pavement, Sutton In Ashfield

3A THREES	us Time	Schedule
-------------	---------	----------

Hucknall Route Timetable:

Sunday	Not Operational
Monday	11:10 PM
Tuesday	11:10 PM
Wednesday	11:10 PM
Thursday	11:10 PM
Friday	Not Operational
Saturday	Not Operational

3A|THREES bus Info

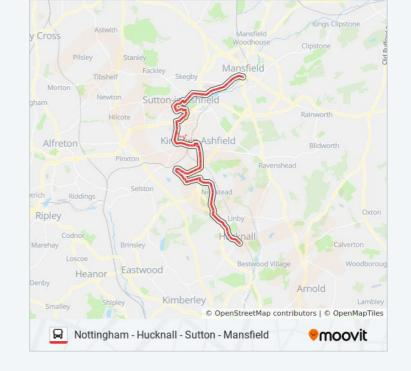
Direction: Hucknall

Stops: 73

Trip Duration: 54 min

Line Summary:

Silk Street, Sutton In Ashfield Coburn Street, Sutton In Ashfield Taylor Crescent, Sutton In Ashfield Limb Crescent, Sutton In Ashfield Thompson Crescent, Sutton In Ashfield Barnes Crescent, Sutton In Ashfield Tom Wass Road, Sutton In Ashfield Raymond Close, Kirkby In Ashfield Wentworth Road, Kirkby In Ashfield Frederick Avenue, Kirkby In Ashfield Bentinck Miners Welfare, Kirkby In Ashfield Kirkby Cross, Kirkby In Ashfield Greenwood Drive, Kirkby In Ashfield Wheatley Avenue, Kirkby In Ashfield Forster Street, Kirkby In Ashfield Council Offices, Kirkby In Ashfield Ellis Street, Kirkby In Ashfield St Thomas Church, Kirkby In Ashfield Cemetery, Kirkby In Ashfield Western Avenue, Kirkby In Ashfield Balls Lane, Kirkby In Ashfield Mutton Hill Bottom, Annesley Nuncargate Road, Annesley Midfield Road, Annesley Fishers Street, Annesley James Street, Nuncargate Longhill Rise, Nuncargate Mill Lane, Kirkby Woodhouse Birds Lane, Kirkby Woodhouse Hardstaff Close, Kirkby Woodhouse Felley Avenue, Kirkby Woodhouse Hamilton Fields, Kirkby Woodhouse St Johns Church, Annesley Woodhouse



Lawns Road, Annesley Woodhouse

Fox Street, Annesley Woodhouse

Acacia Avenue, Annesley

Badger Box, Annesley

All Saints Church, Annesley

Moseley Road, Annesley Cutting

Stewart Way, Annesley Cutting

Hazelford Way, Newstead

Triangle, Newstead

Cemetery, Newstead

Hayes Farm, Newstead

The National School, Wighay

Annesley Road, Wighay

Victoria Street, Wighay

St Marys Way, Hucknall

Brook Street, Hucknall

Titchfield Street, Hucknall

Bus Link, Hucknall

Vine Terrace, Hucknall

Direction: Mansfield

105 stops

VIEW LINE SCHEDULE

Victoria Bus Station, Nottingham

Woodborough Road, Nottingham (Fo01)

Huntingdon Street, Nottingham (Fo12)

Forest Road, Arboretum (Fo34)

Forest Gates, Forest Fields (Fo15)

Redcliffe Road, Sherwood Rise

Mansfield Road, Sherwood Rise (Sh41)

Ebury Road, Sherwood Rise (Sh42)

Bernard Street, Sherwood Rise (Sh43)

Teesdale Road, Sherwood Rise (Sh44)

3A|THREES bus Time Schedule

Mansfield Route Timetable:

Sunday	7:10 AM - 10:30 PM
Monday	5:32 AM - 11:30 PM
Tuesday	5:32 AM - 11:30 PM
Wednesday	5:32 AM - 11:30 PM
Thursday	5:32 AM - 11:30 PM
Friday	5:32 AM - 11:30 PM
Saturday	5:32 AM - 11:30 PM

3A|THREES bus Info

Direction: Mansfield

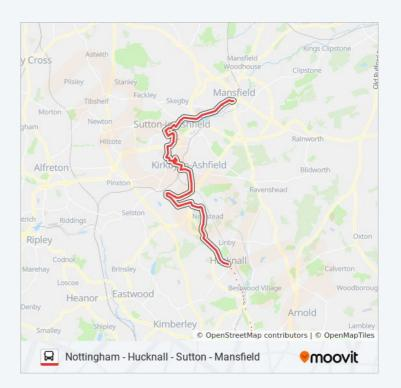
Stops: 105

Trip Duration: 91 min

Leonard Avenue, Sherwood (Sh45) Perry Road, Sherwood (Sh46) Valley Road, Sherwood (Sh47) City Hospital (Sh48) Heathfield Road, Basford (Sh49) Arnold Road, Basford (Sh50) Riber Crescent, Basford (Bw18) Gorse Court, Basford (Bw19) Gala Way, Bulwell (Bw03) Rigley Drive, Top Valley (Bw04) Top Valley Way, Top Valley (Bw05) Bestwood Road, Bulwell (Bu28) Aston Drive, Bulwell Hall (Bu74) Grindon Crescent, Bulwell Hall (Bu75) City Boundary, Bulwell Hall (Bu76) Bypass, Hucknall Nottingham Road, Hucknall Shelton Avenue, Hucknall Jenny Burton Way, Broomhill Beardall Street, Broomhill Ashgate Road, Hucknall Vine Terrace, Hucknall Bus Link, Hucknall Titchfield Street, Hucknall Brook Street, Hucknall St Marys Way, Hucknall Victoria Street, Wighay Annesley Road, Wighay The National School, Wighay Hayes Farm, Newstead Cemetery, Newstead Musters Road, Newstead

Hazelford Way, Newstead

Line Summary:



Stewart Way, Annesley Cutting Moseley Road, Annesley Cutting All Saints Church, Annesley Badger Box, Annesley Acacia Avenue, Annesley Fox Street, Annesley Woodhouse Lawns Road, Annesley Woodhouse St Johns Church, Annesley Woodhouse Hamilton Fields, Kirkby Woodhouse Felley Avenue, Kirkby Woodhouse Hardstaff Close, Kirkby Woodhouse Birds Lane, Kirkby Woodhouse Mill Lane, Kirkby Woodhouse Longhill Rise, Nuncargate James Street, Nuncargate Fishers Street, Annesley Midfield Road, Annesley Mutton Hill Bottom, Annesley Balls Lane, Kirkby In Ashfield Western Avenue, Kirkby In Ashfield Cemetery, Kirkby In Ashfield St Thomas Church, Kirkby In Ashfield Nags Head, Kirkby In Ashfield Council Offices, Kirkby In Ashfield Harcourt Street, Kirkby In Ashfield Hartley Road, Kirkby In Ashfield Park Street, Kirkby In Ashfield Almond Grove, Kirkby In Ashfield Southwell Lane, Kirkby In Ashfield Pine Close, Kirkby In Ashfield Banks Avenue, Kirkby In Ashfield Sycamore Avenue, Kirkby In Ashfield Copeland Road, Kirkby In Ashfield

Searwood Avenue, Kirkby In Ashfield Raymond Close, Kirkby In Ashfield Tom Wass Road, Sutton In Ashfield Barnes Crescent, Sutton In Ashfield Thompson Crescent, Sutton In Ashfield Limb Crescent, Sutton In Ashfield Taylor Crescent, Sutton In Ashfield Coburn Street, Sutton In Ashfield Silk Street, Sutton In Ashfield Spring Road, Sutton In Ashfield Hack Lane, Sutton In Ashfield Lammas Road, Sutton In Ashfield Sutton Bus Station, Sutton In Ashfield Outram Street, Sutton In Ashfield Stoney Street, Sutton In Ashfield Oak Tree Road, Sutton In Ashfield Skegby Road, Sutton In Ashfield Hartington Drive, Sutton Forest Side Mason Street, Sutton Forest Side Unwin Road, Sutton Forest Side Kings Mill Hospital, Sutton In Ashfield Kings Mill Lane, Mansfield Bathwood Drive, Mansfield Hermitage Lane, Mansfield

3A|THREES bus Time Schedule

Nottingham Route Timetable:

Direction: Nottingham

109 stops

VIEW LINE SCHEDULE

Frank Avenue, Mansfield

Botany Avenue, Mansfield

Asda, Mansfield

Community Hospital, Mansfield

Mansfield Bus Station, Mansfield

Mansfield Bus Station, Mansfield Asda, Mansfield Community Hospital, Mansfield Moor Lane, Mansfield Frank Avenue, Mansfield Hermitage Lane, Mansfield Bathwood Drive, Mansfield Kings Mill Lane, Mansfield Kings Mill Hospital, Sutton In Ashfield Unwin Road, Sutton Forest Side Hill Crescent, Sutton Forest Side Hartington Drive, Sutton Forest Side Skegby Road, Sutton In Ashfield Oak Tree Road, Sutton In Ashfield Stoney Street, Sutton In Ashfield Outram Street, Sutton In Ashfield Sutton Bus Station, Sutton In Ashfield Lammas Road, Sutton In Ashfield Hack Lane, Sutton In Ashfield Spring Road, Sutton In Ashfield High Pavement, Sutton In Ashfield Silk Street, Sutton In Ashfield Coburn Street, Sutton In Ashfield Taylor Crescent, Sutton In Ashfield Limb Crescent, Sutton In Ashfield Thompson Crescent, Sutton In Ashfield Barnes Crescent, Sutton In Ashfield Tom Wass Road, Sutton In Ashfield Raymond Close, Kirkby In Ashfield Wentworth Road, Kirkby In Ashfield Copeland Road, Kirkby In Ashfield Sycamore Avenue, Kirkby In Ashfield Banks Avenue, Kirkby In Ashfield

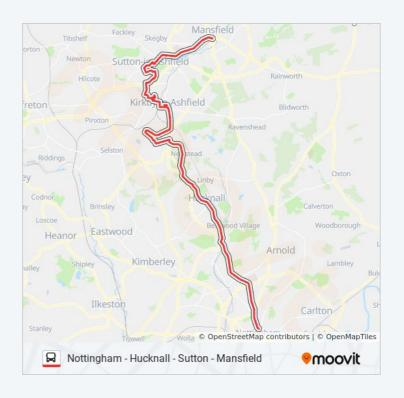
Monday	4:45 AM - 10:10 PM
Tuesday	4:45 AM - 10:10 PM
Wednesday	4:45 AM - 10:10 PM
Thursday	4:45 AM - 10:10 PM
Friday	4:45 AM - 11:10 PM
Saturday	4:50 AM - 11:10 PM

3A|THREES bus Info

Direction: Nottingham

Stops: 109

Trip Duration: 95 min **Line Summary:**



Pine Close, Kirkby In Ashfield Southwell Lane, Kirkby In Ashfield Almond Grove, Kirkby In Ashfield Park Street, Kirkby In Ashfield Hartley Road, Kirkby In Ashfield Harcourt Street, Kirkby In Ashfield Council Offices, Kirkby In Ashfield Ellis Street, Kirkby In Ashfield St Thomas Church, Kirkby In Ashfield Cemetery, Kirkby In Ashfield Western Avenue, Kirkby In Ashfield Balls Lane, Kirkby In Ashfield Mutton Hill Bottom, Annesley Nuncargate Road, Annesley Midfield Road, Annesley Fishers Street, Annesley James Street, Nuncargate Longhill Rise, Nuncargate Mill Lane, Kirkby Woodhouse Birds Lane, Kirkby Woodhouse Hardstaff Close, Kirkby Woodhouse Felley Avenue, Kirkby Woodhouse Hamilton Fields, Kirkby Woodhouse St Johns Church, Annesley Woodhouse Lawns Road, Annesley Woodhouse Fox Street, Annesley Woodhouse Acacia Avenue, Annesley Badger Box, Annesley All Saints Church, Annesley Moseley Road, Annesley Cutting Stewart Way, Annesley Cutting Hazelford Way, Newstead Triangle, Newstead

Cemetery, Newstead Hayes Farm, Newstead The National School, Wighay Annesley Road, Wighay Victoria Street, Wighay St Marys Way, Hucknall Brook Street, Hucknall Titchfield Street, Hucknall Bus Link, Hucknall Vine Terrace, Hucknall Ashgate Road, Hucknall Beardall Street, Broomhill Jenny Burton Way, Broomhill Shelton Avenue, Hucknall Nottingham Road, Hucknall Bypass, Hucknall City Boundary, Bulwell Hall Grindon Crescent, Bulwell Hall Aston Drive, Bulwell Hall Bestwood Road, Bulwell (Bu27) Bestwood Park Drive, Bulwell (Rp19) Top Valley Way, Top Valley (Bw01) Rigley Drive, Top Valley (Bw30) Gala Way, Bulwell (Bw02) Gorse Court, Basford (Bw20) Riber Crescent, Basford (Bw21) Arnold Road, Basford (Sh51) Heathfield Road, Basford (Sh52) City Hospital (Sh53) Ring Road, Sherwood (Sh54) Valley Road, Sherwood (Sh55) Perry Road, Sherwood (Sh56) Leonard Avenue, Sherwood (Sh57)

Teesdale Road, Sherwood Rise (Sh58)

Bernard Street, Sherwood Rise (Sh59)

Ebury Road, Sherwood Rise (Sh60)

Mansfield Road, Sherwood Rise (Sh61)

Redcliffe Road, Sherwood Rise (Fo06)

Forest Gates, Forest Fields (Fo07)

Forest Road, Arboretum (Fo08)

Huntingdon Street, Nottingham (Fo09)

Woodborough Road, Nottingham (Fo10)

Victoria Bus Station, Nottingham

Direction: Sutton In Ashfield

89 stops

VIEW LINE SCHEDULE

Victoria Bus Station, Nottingham

Woodborough Road, Nottingham (Fo01)

Huntingdon Street, Nottingham (Fo12)

Forest Road, Arboretum (Fo34)

Forest Gates, Forest Fields (Fo15)

Redcliffe Road, Sherwood Rise

Mansfield Road, Sherwood Rise (Sh41)

Ebury Road, Sherwood Rise (Sh42)

Bernard Street, Sherwood Rise (Sh43)

Teesdale Road, Sherwood Rise (Sh44)

Leonard Avenue, Sherwood (Sh45)

Perry Road, Sherwood (Sh46)

Valley Road, Sherwood (Sh47)

City Hospital (Sh48)

Heathfield Road, Basford (Sh49)

Arnold Road, Basford (Sh50)

Riber Crescent, Basford (Bw18)

Gorse Court, Basford (Bw19)

Gala Way, Bulwell (Bw03)

3A|THREES bus Time Schedule

Sutton In Ashfield Route Timetable:

Sunday	6:10 PM
Monday	Not Operational
Tuesday	Not Operational
Wednesday	Not Operational
Thursday	Not Operational
Friday	Not Operational
Saturday	Not Operational

3A|THREES bus Info

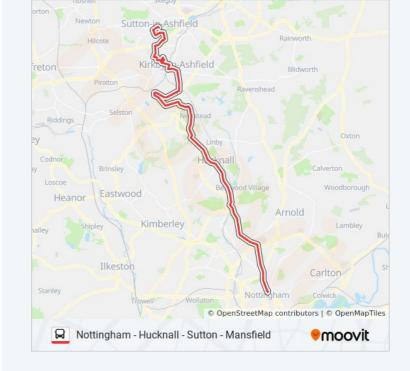
Direction: Sutton In Ashfield

Stops: 89

Trip Duration: 63 min

Line Summary:

Rigley Drive, Top Valley (Bw04) Top Valley Way, Top Valley (Bw05) Bestwood Road, Bulwell (Bu28) Aston Drive, Bulwell Hall (Bu74) Grindon Crescent, Bulwell Hall (Bu75) City Boundary, Bulwell Hall (Bu76) Bypass, Hucknall Nottingham Road, Hucknall Shelton Avenue, Hucknall Jenny Burton Way, Broomhill Beardall Street, Broomhill Ashgate Road, Hucknall Vine Terrace, Hucknall Bus Link, Hucknall Titchfield Street, Hucknall Brook Street, Hucknall St Marys Way, Hucknall Victoria Street, Wighay Annesley Road, Wighay The National School, Wighay Hayes Farm, Newstead Cemetery, Newstead Musters Road, Newstead Hazelford Way, Newstead Stewart Way, Annesley Cutting Moseley Road, Annesley Cutting All Saints Church, Annesley Badger Box, Annesley Acacia Avenue, Annesley Fox Street, Annesley Woodhouse Lawns Road, Annesley Woodhouse St Johns Church, Annesley Woodhouse Hamilton Fields, Kirkby Woodhouse



Felley Avenue, Kirkby Woodhouse Hardstaff Close, Kirkby Woodhouse Birds Lane, Kirkby Woodhouse Mill Lane, Kirkby Woodhouse Longhill Rise, Nuncargate James Street, Nuncargate Fishers Street, Annesley Midfield Road, Annesley Mutton Hill Bottom, Annesley Balls Lane, Kirkby In Ashfield Western Avenue, Kirkby In Ashfield Cemetery, Kirkby In Ashfield St Thomas Church, Kirkby In Ashfield Nags Head, Kirkby In Ashfield Council Offices, Kirkby In Ashfield Harcourt Street, Kirkby In Ashfield Hartley Road, Kirkby In Ashfield Park Street, Kirkby In Ashfield Almond Grove, Kirkby In Ashfield Southwell Lane, Kirkby In Ashfield Pine Close, Kirkby In Ashfield Banks Avenue, Kirkby In Ashfield Sycamore Avenue, Kirkby In Ashfield Copeland Road, Kirkby In Ashfield Searwood Avenue, Kirkby In Ashfield Raymond Close, Kirkby In Ashfield Tom Wass Road, Sutton In Ashfield Barnes Crescent, Sutton In Ashfield Thompson Crescent, Sutton In Ashfield Limb Crescent, Sutton In Ashfield Taylor Crescent, Sutton In Ashfield Coburn Street, Sutton In Ashfield Silk Street, Sutton In Ashfield

Spring Road, Sutton In Ashfield

Hack Lane, Sutton In Ashfield

Lammas Road, Sutton In Ashfield

Sutton Bus Station, Sutton In Ashfield

3A|THREES bus time schedules and route maps are available in an offline PDF at moovitapp.com. Use the <u>Moovit App</u> to see live bus times, train schedule or subway schedule, and step-by-step directions for all public transit in East Midlands.

<u>About Moovit</u> • <u>MaaS Solutions</u> • <u>Supported Countries</u> • <u>Mooviter Community</u>

© 2024 Moovit - All Rights Reserved

Check Live Arrival Times





