9.1|NINES bus time schedule & line map

₽ 9.1|NINES

Alfreton

Get The App

The 9.1|NINES bus line (Alfreton) has 7 routes. For regular weekdays, their operation hours are:

(1) Alfreton: 23:03(2) Alfreton: 01:00(3) Derby: 04:55 - 22:03(4) Mansfield: 05:15 - 22:30(5) Ripley: 16:22(6) South

Normanton: 23:30(7) Sutton In Ashfield: 18:25

Use the Moovit App to find the closest 9.1|NINES bus station near you and find out when is the next 9.1|NINES bus arriving.

Direction: Alfreton

43 stops

VIEW LINE SCHEDULE

Mansfield Bus Station, Mansfield

Asda, Mansfield

Community Hospital, Mansfield

Moor Lane, Mansfield

Frank Avenue, Mansfield

Hermitage Lane, Mansfield

Bathwood Drive, Mansfield

Kings Mill Lane, Mansfield

Kings Mill Hospital, Sutton In Ashfield

Unwin Road, Sutton Forest Side

Hill Crescent, Sutton Forest Side

Hartington Drive, Sutton Forest Side

Skegby Road, Sutton In Ashfield

Oak Tree Road, Sutton In Ashfield

Stoney Street, Sutton In Ashfield

Penn Street, Sutton In Ashfield

Sutton Bus Station, Sutton In Ashfield

Leisure Centre, Sutton In Ashfield

Cemetery, Sutton In Ashfield

Clumber Street, Sutton In Ashfield

9.1 NINES bus Time Schedule

Alfreton Route Timetable:

Sunday	17:30 - 22:00
Monday	23:03
Tuesday	23:03
Wednesday	23:03
Thursday	23:03
Friday	23:03
Saturday	23:03

9.1|NINES bus Info

Direction: Alfreton

Stops: 43

Trip Duration: 38 min **Line Summary:**

Willowbridge Lane, Sutton In Ashfield Mapplewells Road, Sutton In Ashfield

Henning Lane, Sutton In Ashfield

Duke Of Sussex, Fulwood

The Snipe, Fulwood

Common Road, Fulwood

East Midlands Designer Outlet, South Normanton

Berristow Lane, South Normanton

Ball Hill, South Normanton

South Street, South Normanton

Albert Street, South Normanton

Church, South Normanton

Market Place, South Normanton

Market Street, South Normanton

The Hawthorns, South Normanton

George Street, South Normanton

Carnfield Hall, Alfreton

Railway Station, Alfreton

Preston Avenue, Alfreton

Parkin Street, Alfreton

Firs Avenue, Alfreton

High Street Coach Stop, Alfreton

Alfreton Bus Station, Alfreton

Press Alton Clay Cross Astwith Alton Newton Higham Newton Sutton-io-Sinteld Higham Newton Sutton-io-Sinteld Higham Newton Sutton-io-Sinteld Rainwort Kirkby-in-Ashfield Riddings Fritchley Heage Boothgate Heage Boothgate Marehay Alfreton Riddings Ripley Loscoe Eastwood OpenStreetMap contributors | @ OpenMapTiles

Direction: Alfreton

58 stops

VIEW LINE SCHEDULE

Corporation Street, Derby

Fox Street, Derby

St Pauls Church, Little Chester

Caesar Street, Little Chester

Coach And Horses, Little Chester

Chester Park, Little Chester

9.1|NINES bus Time Schedule

Alfreton Route Timetable:

Sunday	01:00
Monday	Not Operational
Tuesday	Not Operational
Wednesday	Not Operational
Thursday	Not Operational
Friday	23:30
Saturday	01:00 - 23:30

Alfreton Road, Little Chester Haslams Lane, Little Chester Tomlinsons Cottages, Little Chester Pektron, Little Chester Croft Lane, Breadsall Church View, Lower Kilburn Tants Meadow, Lower Kilburn Derby Road, Lower Kilburn Kennels, Lower Kilburn Bywell Lane, Kilburn Infants School, Kilburn Alfred Road, Kilburn Vincent Close, Kilburn Windmill Avenue South End, Kilburn The Chase, Kilburn Windmill Avenue North End, Kilburn Chapel Street Cumbersome Corner, Kilburn Bottlebrook Houses, Kilburn Ticknallhill Farm, Denby John Flamsteed School Ryknield Hill Entrance, Denby Denby Visitor Centre, Denby Denby Hall Business Park, Denby Denby Bank, Marehay Upper Marehay Road, Marehay Miners Welfare, Marehay Bowler Street, Marehay Springs Centre, Ripley Leisure Centre, Ripley Market Place, Ripley Chapel Street, Ripley Woodlands Nursing Home, Ripley

Butterley Row, Butterley

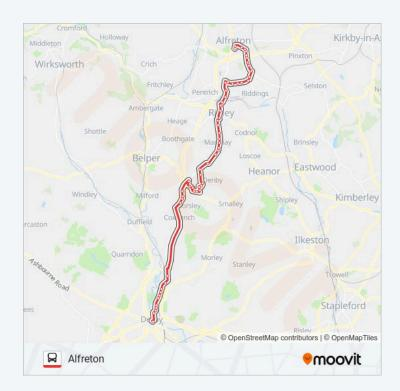
9.1|NINES bus Info

Direction: Alfreton

Stops: 58

Trip Duration: 50 min

Line Summary:



Midland Railway, Butterley Butterley Grange, Butterley Hickton Road, Swanwick Church, Swanwick The Green, Swanwick The Gate, Swanwick St Andrews Close, Swanwick Crays Hill, Swanwick Bridle Lane, Leabrooks Leabrooks Road, Somercotes High Street, Somercotes Wimsey Way, Cotes Park Cotes Park Lane, Cotes Park Monk Road, Cotes Park Abbott Road, Alfreton Flowery Leys Lane, Peasehill Estate Prospect Street, Alfreton

Direction: Derby 102 stops

VIEW LINE SCHEDULE

Ellesmere Avenue, Alfreton

High Street Coach Stop, Alfreton

Alfreton Bus Station, Alfreton

Mansfield Bus Station, Mansfield

Asda, Mansfield

Community Hospital, Mansfield

Moor Lane, Mansfield

Frank Avenue, Mansfield

Hermitage Lane, Mansfield

Bathwood Drive, Mansfield

Kings Mill Lane, Mansfield

Kings Mill Hospital, Sutton In Ashfield

9.1|NINES bus Time Schedule

Derby Route Timetable:

Sunday	08:34 - 21:00
Monday	04:55 - 22:03
Tuesday	04:55 - 22:03
Wednesday	04:55 - 22:03
Thursday	04:55 - 22:03
Friday	04:55 - 22:03
Saturday	04:55 - 22:03

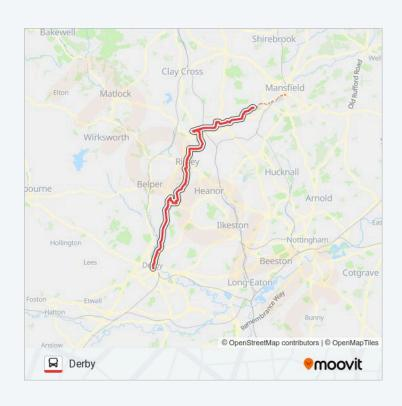
9.1|NINES bus Info

Direction: Derby **Stops:** 102

Unwin Road, Sutton Forest Side Hill Crescent, Sutton Forest Side Hartington Drive, Sutton Forest Side Skegby Road, Sutton In Ashfield Oak Tree Road, Sutton In Ashfield Stoney Street, Sutton In Ashfield Penn Street, Sutton In Ashfield Sutton Bus Station, Sutton In Ashfield Leisure Centre, Sutton In Ashfield Cemetery, Sutton In Ashfield Clumber Street, Sutton In Ashfield Willowbridge Lane, Sutton In Ashfield Mapplewells Road, Sutton In Ashfield Henning Lane, Sutton In Ashfield Duke Of Sussex, Fulwood The Snipe, Fulwood Common Road, Fulwood East Midlands Designer Outlet, South Normanton Berristow Lane, South Normanton Ball Hill, South Normanton South Street, South Normanton Albert Street, South Normanton Church, South Normanton Market Place, South Normanton Market Street, South Normanton The Hawthorns, South Normanton George Street, South Normanton Carnfield Hall, Alfreton Railway Station, Alfreton Preston Avenue, Alfreton Parkin Street, Alfreton

Firs Avenue, Alfreton

Trip Duration: 100 min **Line Summary:**



High Street Coach Stop, Alfreton Alfreton Bus Station, Alfreton Cressy Road, Alfreton Ellesmere Avenue, Alfreton Prospect Street, Alfreton Pease Hill, Alfreton Monk Road, Cotes Park Cotes Park Lane, Cotes Park Wimsey Way, Cotes Park High Street, Somercotes Leabrooks Road, Somercotes Bridle Lane, Leabrooks Crays Hill, Swanwick St Andrews Close, Swanwick The Gate, Swanwick The Green, Swanwick Church, Swanwick Hickton Road, Swanwick Butterley Grange, Butterley Midland Railway, Butterley Butterley Row, Butterley Woodlands Nursing Home, Ripley Argyll Road, Ripley Chapel Street, Ripley Grosvenor Road, Ripley High Street, Ripley Leisure Centre, Ripley Elms Avenue, Ripley Springs Centre, Ripley Bowler Street, Marehay Miners Welfare, Marehay Upper Marehay Road, Marehay

Denby Bank, Marehay Denby Hall Business Park, Denby Denby Visitor Centre, Denby John Flamsteed School Ryknield Hill Entrace, Ticknallhill Farm, Denby Bottlebrook Houses, Kilburn Chapel Street Cumbersome Corner, Kilburn Windmill Avenue North End, Kilburn The Chase, Kilburn Windmill Avenue South End, Kilburn Vincent Close, Kilburn Alfred Road, Kilburn Infants School, Kilburn Bywell Lane, Kilburn Kennels, Lower Kilburn Derby Road, Lower Kilburn Tants Meadow, Lower Kilburn Church View, Lower Kilburn Croft Lane, Breadsall Pektron, Little Chester Tomlinsons Cottages, Little Chester Haslams Lane, Little Chester Alfreton Road, Little Chester Chester Park, Little Chester Coach And Horses, Little Chester St Pauls Church, Little Chester Fox Street, Derby Derwent Street, Derby Corporation Street, Derby

9.1|**NINES bus Time Schedule**Mansfield Route Timetable:

Corporation Street, Derby
Fox Street, Derby
St Pauls Church, Little Chester
Caesar Street, Little Chester
Coach And Horses, Little Chester
Chester Park, Little Chester
Alfreton Road, Little Chester
Haslams Lane, Little Chester
Tomlinsons Cottages, Little Chester
Pektron, Little Chester
Croft Lane, Breadsall
Church View, Lower Kilburn
Tants Meadow, Lower Kilburn
Derby Road, Lower Kilburn
Kennels, Lower Kilburn
Bywell Lane, Kilburn
Infants School, Kilburn
Alfred Road, Kilburn
Vincent Close, Kilburn
Windmill Avenue South End, Kilburn
The Chase, Kilburn
Windmill Avenue North End, Kilburn
Chapel Street Cumbersome Corner, Kilburn
Bottlebrook Houses, Kilburn
Ticknallhill Farm, Denby
John Flamsteed School Ryknield Hill Entrance, Denby
Denby Visitor Centre, Denby
Denby Hall Business Park, Denby
Denby Bank, Marehay
Upper Marehay Road, Marehay
Miners Welfare, Marehay

VIEW LINE SCHEDULE

Sunday	09:12 - 22:35
Monday	05:15 - 22:30
Tuesday	05:15 - 22:30
Wednesday	05:15 - 22:30
Thursday	05:15 - 22:30
Friday	05:15 - 22:30
Saturday	05:20 - 22:30

9.1|NINES bus Info

Direction: Mansfield

Stops: 100

Trip Duration: 93 min **Line Summary:**



Bowler Street, Marehay Springs Centre, Ripley Leisure Centre, Ripley Market Place, Ripley Chapel Street, Ripley Woodlands Nursing Home, Ripley Butterley Row, Butterley Midland Railway, Butterley Butterley Grange, Butterley Hickton Road, Swanwick Church, Swanwick The Green, Swanwick The Gate, Swanwick St Andrews Close, Swanwick Crays Hill, Swanwick Bridle Lane, Leabrooks Leabrooks Road, Somercotes High Street, Somercotes Wimsey Way, Cotes Park Cotes Park Lane, Cotes Park Monk Road, Cotes Park Abbott Road, Alfreton Flowery Leys Lane, Peasehill Estate Prospect Street, Alfreton Ellesmere Avenue, Alfreton High Street Coach Stop, Alfreton Alfreton Bus Station, Alfreton Cressy Road, Alfreton Firs Avenue, Alfreton Meadow Lane, Alfreton Parkin Street, Alfreton Railway Station, Alfreton

Carnfield Hall, Alfreton George Street, South Normanton Union Street, South Normanton Market Street Junction, South Normanton Market Street, South Normanton Market Place, South Normanton Church, South Normanton Duke Street, South Normanton Thornhill Drive, South Normanton Ball Hill, South Normanton Berristow Lane, South Normanton East Midlands Designer Outlet, South Normanton Common Road, Fulwood The Snipe, Fulwood Duke Of Sussex, Fulwood Henning Lane, Sutton In Ashfield Charnwood Street, Sutton In Ashfield Twin Oaks Drive, Sutton In Ashfield Cemetery, Sutton In Ashfield Leisure Centre, Sutton In Ashfield Sutton Bus Station, Sutton In Ashfield Penn Street, Sutton In Ashfield Stoney Street, Sutton In Ashfield Oak Tree Road, Sutton In Ashfield Skegby Road, Sutton In Ashfield Hartington Drive, Sutton Forest Side Mason Street, Sutton Forest Side Unwin Road, Sutton Forest Side Kings Mill Hospital, Sutton In Ashfield Kings Mill Lane, Mansfield Bathwood Drive, Mansfield Hermitage Lane, Mansfield

Frank Avenue, Mansfield

Botany Avenue, Mansfield

Community Hospital, Mansfield

Asda, Mansfield

Mansfield Bus Station, Mansfield

Direction: Ripley

67 stops

VIEW LINE SCHEDULE

Mansfield Bus Station, Mansfield

Asda, Mansfield

Community Hospital, Mansfield

Moor Lane, Mansfield

Frank Avenue, Mansfield

Hermitage Lane, Mansfield

Bathwood Drive, Mansfield

Kings Mill Lane, Mansfield

Kings Mill Hospital, Sutton In Ashfield

Unwin Road, Sutton Forest Side

Hill Crescent, Sutton Forest Side

Hartington Drive, Sutton Forest Side

Skegby Road, Sutton In Ashfield

Oak Tree Road, Sutton In Ashfield

Stoney Street, Sutton In Ashfield

Penn Street, Sutton In Ashfield

Sutton Bus Station, Sutton In Ashfield

Leisure Centre, Sutton In Ashfield

Cemetery, Sutton In Ashfield

Clumber Street, Sutton In Ashfield

Willowbridge Lane, Sutton In Ashfield

Mapplewells Road, Sutton In Ashfield

Henning Lane, Sutton In Ashfield

Duke Of Sussex, Fulwood

9.1|NINES bus Time Schedule

Ripley Route Timetable:

Sunday	16:22
Monday	Not Operational
Tuesday	Not Operational
Wednesday	Not Operational
Thursday	Not Operational
Friday	Not Operational
Saturday	Not Operational

9.1|NINES bus Info

Direction: Ripley

Stops: 67

Trip Duration: 58 min **Line Summary:**



The Snipe, Fulwood Common Road, Fulwood East Midlands Designer Outlet, South Normanton Berristow Lane, South Normanton Ball Hill, South Normanton South Street, South Normanton Albert Street, South Normanton Church, South Normanton Market Place, South Normanton Market Street, South Normanton The Hawthorns, South Normanton George Street, South Normanton Carnfield Hall, Alfreton Railway Station, Alfreton Preston Avenue, Alfreton Parkin Street, Alfreton Firs Avenue, Alfreton High Street Coach Stop, Alfreton Alfreton Bus Station, Alfreton Cressy Road, Alfreton Ellesmere Avenue, Alfreton Prospect Street, Alfreton Pease Hill, Alfreton Monk Road, Cotes Park Cotes Park Lane, Cotes Park Wimsey Way, Cotes Park High Street, Somercotes Leabrooks Road, Somercotes Bridle Lane, Leabrooks Crays Hill, Swanwick St Andrews Close, Swanwick The Gate, Swanwick

The Green, Swanwick
Church, Swanwick
Hickton Road, Swanwick
Butterley Grange, Butterley
Midland Railway, Butterley
Butterley Row, Butterley
Woodlands Nursing Home, Ripley
Argyll Road, Ripley
Chapel Street, Ripley
Grosvenor Road, Ripley

Direction: South Normanton

67 stops

VIEW LINE SCHEDULE

Market Place, Ripley

Corporation Street, Derby

Fox Street, Derby

St Pauls Church, Little Chester

Caesar Street, Little Chester

Coach And Horses, Little Chester

Chester Park, Little Chester

Alfreton Road, Little Chester

Haslams Lane, Little Chester

Tomlinsons Cottages, Little Chester

Pektron, Little Chester

Croft Lane, Breadsall

Church View, Lower Kilburn

Tants Meadow, Lower Kilburn

Derby Road, Lower Kilburn

Kennels, Lower Kilburn

Bywell Lane, Kilburn

Infants School, Kilburn

Alfred Road, Kilburn

Sunday	02:30
Monday	23:30
Tuesday	23:30

9.1|NINES bus Time ScheduleSouth Normanton Route Timetable:

Monday 23:30
Tuesday 23:30
Wednesday 23:30
Thursday 23:30
Friday Not Operational
Saturday 02:30

9.1|NINES bus Info

Direction: South Normanton

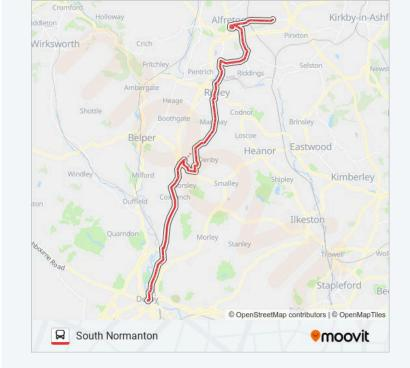
Stops: 67

Trip Duration: 52 min

Line Summary:

Vincent Close, Kilburn Windmill Avenue South End, Kilburn The Chase, Kilburn Windmill Avenue North End, Kilburn Chapel Street Cumbersome Corner, Kilburn Bottlebrook Houses, Kilburn Ticknallhill Farm, Denby John Flamsteed School Ryknield Hill Entrance, Denby Denby Visitor Centre, Denby Denby Hall Business Park, Denby Denby Bank, Marehay Upper Marehay Road, Marehay Miners Welfare, Marehay Bowler Street, Marehay Springs Centre, Ripley Leisure Centre, Ripley Market Place, Ripley Chapel Street, Ripley Woodlands Nursing Home, Ripley Butterley Row, Butterley Midland Railway, Butterley Butterley Grange, Butterley Hickton Road, Swanwick Church, Swanwick The Green, Swanwick The Gate, Swanwick St Andrews Close, Swanwick Crays Hill, Swanwick Bridle Lane, Leabrooks Leabrooks Road, Somercotes High Street, Somercotes

Wimsey Way, Cotes Park



Cotes Park Lane, Cotes Park

Monk Road, Cotes Park

Abbott Road, Alfreton

Flowery Leys Lane, Peasehill Estate

Prospect Street, Alfreton

Ellesmere Avenue, Alfreton

High Street Coach Stop, Alfreton

Alfreton Bus Station, Alfreton

Cressy Road, Alfreton

Firs Avenue, Alfreton

Meadow Lane, Alfreton

Parkin Street, Alfreton

Railway Station, Alfreton

Carnfield Hall, Alfreton

Direction: Sutton In Ashfield

George Street, South Normanton

Union Street, South Normanton

Market Street Junction, South Normanton

84 stops

VIEW LINE SCHEDULE

Corporation Street, Derby

Fox Street, Derby

St Pauls Church, Little Chester

Caesar Street, Little Chester

Coach And Horses, Little Chester

Chester Park, Little Chester

Alfreton Road, Little Chester

Haslams Lane, Little Chester

Tomlinsons Cottages, Little Chester

Pektron, Little Chester

Croft Lane, Breadsall

Church View. Lower Kilburn

9.1|NINES bus Time Schedule

Sutton In Ashfield Route Timetable:

Sunday	Not Operational
Monday	18:25
Tuesday	18:25
Wednesday	18:25
Thursday	18:25
Friday	18:25
Saturday	18:25

9.1|NINES bus Info

Direction: Sutton In Ashfield

Stops: 84

Trip Duration: 75 min

Line Summary:

Tants Meadow, Lower Kilburn Derby Road, Lower Kilburn Kennels, Lower Kilburn Bywell Lane, Kilburn Infants School, Kilburn Alfred Road, Kilburn Vincent Close, Kilburn Windmill Avenue South End, Kilburn The Chase, Kilburn Windmill Avenue North End, Kilburn Chapel Street Cumbersome Corner, Kilburn Bottlebrook Houses, Kilburn Ticknallhill Farm, Denby John Flamsteed School Ryknield Hill Entrance, Denby Denby Visitor Centre, Denby Denby Hall Business Park, Denby Denby Bank, Marehay Upper Marehay Road, Marehay Miners Welfare, Marehay Bowler Street, Marehay Springs Centre, Ripley Leisure Centre, Ripley Market Place, Ripley Chapel Street, Ripley Woodlands Nursing Home, Ripley Butterley Row, Butterley Midland Railway, Butterley Butterley Grange, Butterley Hickton Road, Swanwick Church, Swanwick The Green, Swanwick

The Gate, Swanwick



St Andrews Close, Swanwick Crays Hill, Swanwick Bridle Lane, Leabrooks Leabrooks Road, Somercotes High Street, Somercotes Wimsey Way, Cotes Park Cotes Park Lane, Cotes Park Monk Road, Cotes Park Abbott Road, Alfreton Flowery Leys Lane, Peasehill Estate Prospect Street, Alfreton Ellesmere Avenue, Alfreton High Street Coach Stop, Alfreton Alfreton Bus Station, Alfreton Cressy Road, Alfreton Firs Avenue, Alfreton Meadow Lane, Alfreton Parkin Street, Alfreton Railway Station, Alfreton Carnfield Hall, Alfreton George Street, South Normanton Union Street, South Normanton Market Street Junction, South Normanton Market Street, South Normanton Market Place, South Normanton Church, South Normanton Duke Street, South Normanton Thornhill Drive, South Normanton Ball Hill, South Normanton Berristow Lane, South Normanton East Midlands Designer Outlet, South Normanton Common Road, Fulwood

The Snipe, Fulwood	
Duke Of Sussex, Fulwood	
Henning Lane, Sutton In Ashfield	
Charnwood Street, Sutton In Ashfield	
Twin Oaks Drive, Sutton In Ashfield	
Cemetery, Sutton In Ashfield	
Leisure Centre, Sutton In Ashfield	
Sutton Bus Station, Sutton In Ashfield	

9.1|NINES bus time schedules and route maps are available in an offline PDF at moovitapp.com. Use the Moovit App to see live bus times, train schedule or subway schedule, and step-by-step directions for all public transit in East Midlands.

© 2024 Moovit - All Rights Reserved