MOOVIL 1 bus time schedule & line map



Darlington - Tow Law

The 1 bus line (Darlington - Tow Law) has 6 routes. For regular weekdays, their operation hours are: (1) Crook: 05:58 - 22:40(2) Darlington: 05:41 - 19:45(3) Faverdale: 20:45(4) Tindale Crescent: 22:10 - 23:10(5) Tow Law: 06:13 - 19:05(6) West Park: 22:10 - 23:10

Use the Moovit App to find the closest 1 bus station near you and find out when is the next 1 bus arriving.

Direction: Crook

71 stops VIEW LINE SCHEDULE

Tubwell Row, Darlington

Town Hall, Darlington

Four Riggs, Darlington

Maude Street, Darlington

Holy Trinity Church, Darlington

St Teresa's Hospice, Pierremont

Pierremont Crescent, Pierremont

Dene Grove, Pierremont

Cockerton Library, Cockerton

Brinkburn Road, Cockerton

Laing Street, Cockerton

Auckland Oval, Cockerton

Beck House, Faverdale

Westgate Crescent, Faverdale

John Fowler Way, West Park

Burtree Gate

Auction Mart, Burtree Gate

Village Hall, Heighington

Hall Lane, Heighington

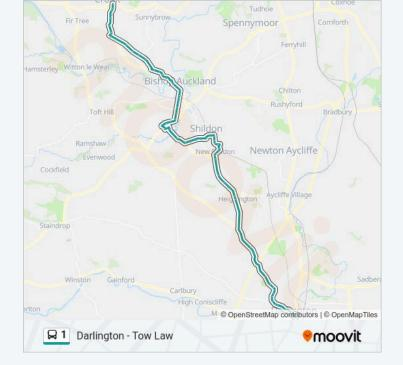
Redworth Hall Hotel, Redworth

Surtees Road, Redworth

1 bus Time Schedule Crook Route Timetable:

Sunday	Not Operational
Monday	05:58 - 22:40
Tuesday	05:58 - 22:40
Wednesday	05:58 - 22:40
Thursday	05:58 - 22:40
Friday	05:58 - 22:40
Saturday	07:30 - 22:40

1 bus Info Direction: Crook Stops: 71 Trip Duration: 75 min Line Summary: Red House Farm, Redworth Redworth Road-Industrial Estate, Shildon All Saints - Redworth Road, Shildon All Saints - Dale Road, Shildon Dale Road Industrial Estate, Shildon Hilsdon Drive - Spout Lane, Shildon Hilsdon Drive, Shildon Jubilee Crescent - Maple Court, Shildon Jubilee Road - Chestnut Close, Shildon Jubilee Road - Coronation Ave, Shildon Jubilee Road - School, Shildon King William, Shildon St Johns Church, Shildon Main Street, Shildon West Road, Shildon Cemetery, Shildon Blue Houses, Shildon Farm, Tindale Crescent Premier Inn, Tindale Crescent Football Ground, Tindale Crescent Club - Watling Road, Tindale Crescent Watling Road - Bakery, Bishop Auckland Watling Road - Lime Grove, Bishop Auckland Watling Road - Aclet Hotel, Bishop Auckland Cabin Gate, Bishop Auckland Cockton Hill Club, Bishop Auckland General Hospital, Bishop Auckland Railway Station Bus Stop, Bishop Auckland Newgate Street - Medical Centre, Bishop Auckland Newgate St Methodist Ch, Bishop Auckland Newgate Street Stand E, Bishop Auckland Newton Cap Bridge, Bishop Auckland



St Pauls Church, Toronto
Police House, Toronto
Addison Road, Toronto
Toronto Lodge Hotel, Toronto Lodge
Pixley Hill Cottages, Pixley Hill
Hunwick Road Ends, Pixley Hill
Reservoir, North Bitchburn
North Beechburn Terrace, North Bitchburn
North Bitchburn Bank, Howden Le Wear
Bridge Street, Howden Le Wear
High Street, Howden Le Wear
Cemetery, Howden Le Wear
High Beechburn Lane End, Howden Le Wear
New Road Factories, Crook
Firtree Garage, Crook
South End Villas, Crook
New Road, Crook
Market Place, Crook

Direction: Darlington

104 stops <u>VIEW LINE SCHEDULE</u>

Inkerman - Turning Circle, Tow Law	
Inkerman - Garage, Tow Law	
Dans Castle - Aged Miners Homes, Tow Law	
Dans Castle - Surtees, Tow Law	
Dans Castle - Methodist Church, Tow Law	
Co-Op (Former Mart), Tow Law	
Post Office, Tow Law	
Working Mens Club, Tow Law	
Bridge Street, Tow Law	
Helme Park Garage, Tow Law	
Park Terrace, Tow Law	

1 bus Time Schedule

Darlington Route Timetable:

Sunday	08:49 - 18:49
Monday	05:41 - 19:45
Tuesday	05:41 - 19:45
Wednesday	05:41 - 19:45
Thursday	05:41 - 19:45
Friday	05:41 - 19:45
Saturday	06:34 - 19:45

1 bus Info Direction: Darlington Stops: 104 Trip Duration: 91 min Line Summary: Front Street-The Paddock, SunnisidePost Office - Sun Inn, SunnisideGarden Terrace, SunnisideGrange Farm, SunnisideSt Thomas Church, StanleyAlma Terrace, StanleyCo-Operative Terrace, Stanley

Turning Circle, Stanley

Co-Operative Terrace, Stanley

Working Mens Club, Billy Row

Royal George, Billy Row

War Memorial, Billy Row

Shop, Roddymoor

Oak Gardens, Roddymoor

Shop, Roddymoor

Roddymoor Road End, Billy Row

Fire Station Cottage, Crook

Whitwell Terrace, Crook

Tennyson Terrace, Crook

Aged Miners Homes, Crook

Acacia Gardens, Crook

Pinetree Gardens, Crook

Lax Terrace, Crook

Football Ground, Crook

Market Place, Crook

New Road, Crook

South End Villas, Crook

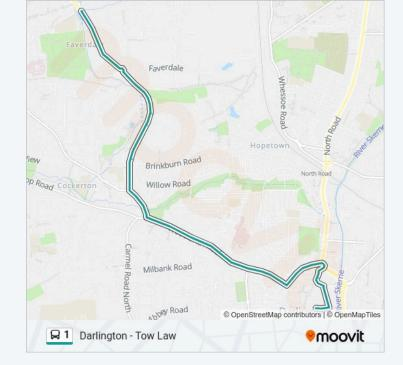
Firtree Garage, Crook

New Road Factories, Crook

High Beechburn Lane End, Howden Le Wear

Cemetery, Howden Le Wear

High Street, Howden Le Wear



Bridge Street, Howden Le Wear North Bitchburn Bank, Howden Le Wear North Beechburn Terrace, North Bitchburn Reservoir, North Bitchburn Hunwick Road Ends, Pixley Hill Pixley Hill Cottages, Pixley Hill Toronto Lodge Hotel, Toronto Lodge Addison Road, Toronto Police House, Toronto St Pauls Church, Toronto Newton Cap Bridge, Bishop Auckland Newgate Street Stand C, Bishop Auckland Newgate St Methodist Ch, Bishop Auckland Newgate Street - Medical Centre, Bishop Auckland General Hospital, Bishop Auckland Cockton Hill Club, Bishop Auckland Cabin Gate, Bishop Auckland Watling Road - Aclet Hotel, Bishop Auckland Watling Road - Lime Grove, Bishop Auckland Watling Road - Bakery, Bishop Auckland Club - Watling Road, Tindale Crescent Football Ground, Tindale Crescent Premier Inn, Tindale Crescent Farm, Tindale Crescent Blue Houses, Shildon Cemetery, Shildon West Road, Shildon Main Street, Shildon St Johns Church, Shildon King William, Shildon Jubilee Road - School, Shildon Jubilee Road - Coronation Ave, Shildon

Jubilee Road - Chestnut Close, Shildon Jubilee Crescent - Maple Court, Shildon Hilsdon Drive, Shildon Hilsdon Drive - Spout Lane, Shildon Dale Road Industrial Estate, Shildon All Saints - Dale Road, Shildon All Saints - Redworth Road, Shildon Redworth Road-Industrial Estate, Shildon Red House Farm, Redworth Surtees Road, Redworth Redworth Hall Hotel, Redworth Village Hall, Heighington Auction Mart, Burtree Gate Burtree Gate John Fowler Way, West Park Westgate Crescent, Faverdale Beck House, Faverdale Auckland Oval, Cockerton Laing Street, Cockerton Brinkburn Road, Cockerton Cockerton Library, Cockerton Dene Grove, Pierremont Pierremont Crescent, Pierremont Hawkesbury Mews, Pierremont Holy Trinity Church, Darlington Maude Street, Darlington Four Riggs, Darlington Northgate, Darlington Tubwell Row, Darlington

Direction: Faverdale

91 stops VIEW LINE SCHEDULE

1 bus Time Schedule Faverdale Route Timetable:

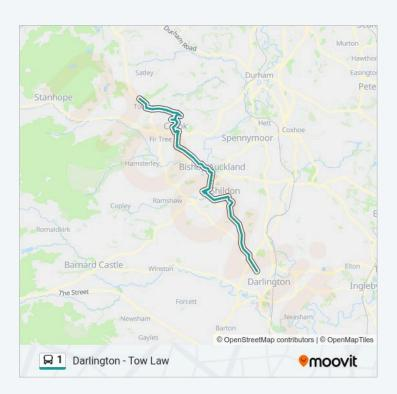
Sunday

Not Operational

Inkerman - Turning Circle, Tow Law
Inkerman - Garage, Tow Law
Dans Castle - Aged Miners Homes, Tow Law
Dans Castle - Surtees, Tow Law
Dans Castle - Methodist Church, Tow Law
Co-Op (Former Mart), Tow Law
Post Office, Tow Law
Working Mens Club, Tow Law
Bridge Street, Tow Law
Helme Park Garage, Tow Law
Park Terrace, Tow Law
Front Street-The Paddock, Sunniside
Post Office - Sun Inn, Sunniside
Garden Terrace, Sunniside
Grange Farm, Sunniside
St Thomas Church, Stanley
Alma Terrace, Stanley
Alma Terrace, Stanley Co-Operative Terrace, Stanley
Co-Operative Terrace, Stanley
Co-Operative Terrace, Stanley Turning Circle, Stanley
Co-Operative Terrace, Stanley Turning Circle, Stanley Co-Operative Terrace, Stanley
Co-Operative Terrace, Stanley Turning Circle, Stanley Co-Operative Terrace, Stanley Working Mens Club, Billy Row
Co-Operative Terrace, Stanley Turning Circle, Stanley Co-Operative Terrace, Stanley Working Mens Club, Billy Row Royal George, Billy Row
Co-Operative Terrace, Stanley Turning Circle, Stanley Co-Operative Terrace, Stanley Working Mens Club, Billy Row Royal George, Billy Row War Memorial, Billy Row
Co-Operative Terrace, Stanley Turning Circle, Stanley Co-Operative Terrace, Stanley Working Mens Club, Billy Row Royal George, Billy Row War Memorial, Billy Row Shop, Roddymoor
Co-Operative Terrace, Stanley Turning Circle, Stanley Co-Operative Terrace, Stanley Working Mens Club, Billy Row Royal George, Billy Row War Memorial, Billy Row Shop, Roddymoor Oak Gardens, Roddymoor
Co-Operative Terrace, Stanley Turning Circle, Stanley Co-Operative Terrace, Stanley Working Mens Club, Billy Row Royal George, Billy Row War Memorial, Billy Row Shop, Roddymoor Oak Gardens, Roddymoor Shop, Roddymoor
Co-Operative Terrace, Stanley Turning Circle, Stanley Co-Operative Terrace, Stanley Working Mens Club, Billy Row Royal George, Billy Row War Memorial, Billy Row Shop, Roddymoor Oak Gardens, Roddymoor Shop, Roddymoor Roddymoor Road End, Billy Row
Co-Operative Terrace, Stanley Turning Circle, Stanley Co-Operative Terrace, Stanley Working Mens Club, Billy Row Royal George, Billy Row War Memorial, Billy Row Shop, Roddymoor Oak Gardens, Roddymoor Shop, Roddymoor Roddymoor Road End, Billy Row Fire Station Cottage, Crook
Co-Operative Terrace, Stanley Turning Circle, Stanley Co-Operative Terrace, Stanley Working Mens Club, Billy Row Royal George, Billy Row War Memorial, Billy Row Shop, Roddymoor Oak Gardens, Roddymoor Shop, Roddymoor Roddymoor Road End, Billy Row Fire Station Cottage, Crook Whitwell Terrace, Crook

Monday	20:45
Tuesday	20:45
Wednesday	20:45
Thursday	20:45
Friday	20:45
Saturday	20:45

1 bus Info Direction: Faverdale Stops: 91 Trip Duration: 78 min Line Summary:



Pinetree Gardens, Crook Lax Terrace, Crook Football Ground, Crook Market Place, Crook New Road, Crook South End Villas, Crook Firtree Garage, Crook New Road Factories, Crook High Beechburn Lane End, Howden Le Wear Cemetery, Howden Le Wear High Street, Howden Le Wear Bridge Street, Howden Le Wear North Bitchburn Bank, Howden Le Wear North Beechburn Terrace, North Bitchburn Reservoir, North Bitchburn Hunwick Road Ends, Pixley Hill Pixley Hill Cottages, Pixley Hill Toronto Lodge Hotel, Toronto Lodge Addison Road, Toronto Police House, Toronto St Pauls Church, Toronto Newton Cap Bridge, Bishop Auckland Newgate Street Stand C, Bishop Auckland Newgate St Methodist Ch, Bishop Auckland Newgate Street - Medical Centre, Bishop Auckland General Hospital, Bishop Auckland Cockton Hill Club, Bishop Auckland Cabin Gate, Bishop Auckland Watling Road - Aclet Hotel, Bishop Auckland Watling Road - Lime Grove, Bishop Auckland Watling Road - Bakery, Bishop Auckland Club - Watling Road, Tindale Crescent

Football Ground, Tindale Crescent Premier Inn, Tindale Crescent Farm, Tindale Crescent Blue Houses, Shildon Cemetery, Shildon West Road, Shildon Main Street, Shildon St Johns Church, Shildon King William, Shildon Jubilee Road - School, Shildon Jubilee Road - Coronation Ave, Shildon Jubilee Road - Chestnut Close, Shildon Jubilee Crescent - Maple Court, Shildon Hilsdon Drive, Shildon Hilsdon Drive - Spout Lane, Shildon Dale Road Industrial Estate, Shildon All Saints - Dale Road, Shildon All Saints - Redworth Road, Shildon Redworth Road-Industrial Estate, Shildon Red House Farm, Redworth Surtees Road, Redworth Redworth Hall Hotel, Redworth Village Hall, Heighington Auction Mart, Burtree Gate Burtree Gate John Fowler Way, West Park Westgate Crescent, Faverdale

Direction: Tindale Crescent

30 stops VIEW LINE SCHEDULE

Market Place, Crook

New Road, Crook

1 bus Time Schedule

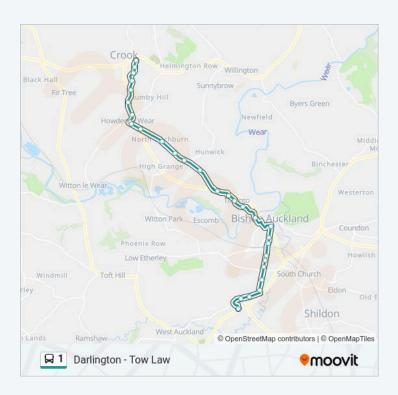
Tindale Crescent Route Timetable:

Sunday	Not Operational
Monday	22:10 - 23:10
Tuesday	22:10 - 23:10

South End Villas, Crook
Firtree Garage, Crook
New Road Factories, Crook
High Beechburn Lane End, Howden Le Wear
Cemetery, Howden Le Wear
High Street, Howden Le Wear
Bridge Street, Howden Le Wear
North Bitchburn Bank, Howden Le Wear
North Beechburn Terrace, North Bitchburn
Reservoir, North Bitchburn
Hunwick Road Ends, Pixley Hill
Pixley Hill Cottages, Pixley Hill
Toronto Lodge Hotel, Toronto Lodge
Addison Road, Toronto
Police House, Toronto
St Pauls Church, Toronto
Newton Cap Bridge, Bishop Auckland
Newgate Street Stand C, Bishop Auckland
Newgate St Methodist Ch, Bishop Auckland
Newgate Street - Medical Centre, Bishop Auckland
General Hospital, Bishop Auckland
Cockton Hill Club, Bishop Auckland
Cabin Gate, Bishop Auckland
Watling Road - Aclet Hotel, Bishop Auckland
Watling Road - Lime Grove, Bishop Auckland
Watling Road - Bakery, Bishop Auckland
Club - Watling Road, Tindale Crescent
Football Ground, Tindale Crescent

Wednesday	22:10 - 23:10
Thursday	22:10 - 23:10
Friday	22:10 - 23:10
Saturday	22:10 - 23:10

1 bus Info Direction: Tindale Crescent Stops: 30 Trip Duration: 28 min Line Summary:



1 bus Time Schedule Tow Law Route Timetable:

Sunday	09:05 - 18:05
Monday	06:13 - 19:05

Tubwell Row, Darlington

VIEW LINE SCHEDULE

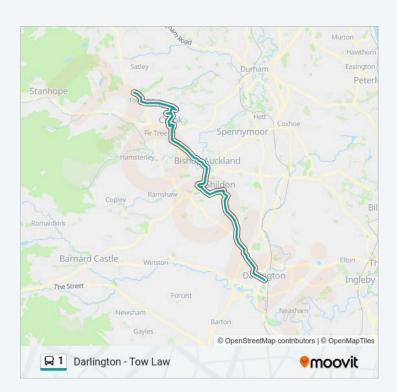
Direction: Tow Law

109 stops

Town Hall, Darlington
Four Riggs, Darlington
Maude Street, Darlington
Holy Trinity Church, Darlington
St Teresa's Hospice, Pierremont
Pierremont Crescent, Pierremont
Dene Grove, Pierremont
Cockerton Library, Cockerton
Brinkburn Road, Cockerton
Laing Street, Cockerton
Auckland Oval, Cockerton
Beck House, Faverdale
Westgate Crescent, Faverdale
John Fowler Way, West Park
Burtree Gate
Auction Mart, Burtree Gate
Village Hall, Heighington
Hall Lane, Heighington
Redworth Hall Hotel, Redworth
Surtees Road, Redworth
Red House Farm, Redworth
Redworth Road-Industrial Estate, Shildon
All Saints - Redworth Road, Shildon
All Saints - Dale Road, Shildon
Dale Road Industrial Estate, Shildon
Hilsdon Drive - Spout Lane, Shildon
Hilsdon Drive, Shildon
Jubilee Crescent - Maple Court, Shildon
Jubilee Road - Chestnut Close, Shildon
Jubilee Road - Coronation Ave, Shildon
Jubilee Road - School, Shildon
King William, Shildon

Tuesday	06:13 - 19:05
Wednesday	06:13 - 19:05
Thursday	06:13 - 19:05
Friday	06:13 - 19:05
Saturday	07:00 - 19:05

1 bus Info Direction: Tow Law Stops: 109 Trip Duration: 99 min Line Summary:



St Johns Church, Shildon Main Street, Shildon West Road, Shildon Cemetery, Shildon Blue Houses, Shildon Farm, Tindale Crescent Premier Inn, Tindale Crescent Football Ground, Tindale Crescent Club - Watling Road, Tindale Crescent Watling Road - Bakery, Bishop Auckland Watling Road - Lime Grove, Bishop Auckland Watling Road - Aclet Hotel, Bishop Auckland Cabin Gate, Bishop Auckland Cockton Hill Club, Bishop Auckland General Hospital, Bishop Auckland Railway Station Bus Stop, Bishop Auckland Newgate Street - Medical Centre, Bishop Auckland Newgate St Methodist Ch, Bishop Auckland Newgate Street Stand E, Bishop Auckland Newton Cap Bridge, Bishop Auckland St Pauls Church, Toronto Police House, Toronto Addison Road, Toronto Toronto Lodge Hotel, Toronto Lodge Pixley Hill Cottages, Pixley Hill Hunwick Road Ends, Pixley Hill Reservoir, North Bitchburn North Beechburn Terrace, North Bitchburn North Bitchburn Bank, Howden Le Wear Bridge Street, Howden Le Wear High Street, Howden Le Wear Cemetery, Howden Le Wear

High Beechburn Lane End, Howden Le Wear New Road Factories, Crook Firtree Garage, Crook South End Villas, Crook New Road, Crook Market Place, Crook Football Ground, Crook Lax Terrace, Crook Pinetree Gardens, Crook Low Mown Meadows - Shops, Crook Acacia Gardens, Crook Aged Miners Homes, Crook Tennyson Terrace, Crook Whitwell Terrace, Crook Farrers Arms, Crook Fire Station Cottage, Crook Temperance Terrace, Crook Roddymoor Road End, Billy Row Shop, Roddymoor Oak Gardens, Roddymoor Shop, Roddymoor War Memorial, Billy Row Royal George, Billy Row Working Mens Club, Billy Row Co-Operative Terrace, Stanley Turning Circle, Stanley Co-Operative Terrace, Stanley Alma Terrace, Stanley St Thomas Church, Stanley Grange Farm, Sunniside Garden Terrace, Sunniside Post Office - Sun Inn, Sunniside

Front Street-The Paddock, Sunniside Park Terrace, Tow Law Helme Park Garage, Tow Law Bridge Street, Tow Law Working Mens Club, Tow Law Post Office, Tow Law Co-Op (Former Mart), Tow Law Dans Castle - Methodist Church, Tow Law Dans Castle - Surtees, Tow Law Dans Castle - Aged Miners Homes, Tow Law Inkerman - Garage, Tow Law

Direction: West Park

15 stops VIEW LINE SCHEDULE

Tubwell Row, Darlington

Town Hall, Darlington

Four Riggs, Darlington

Maude Street, Darlington

Holy Trinity Church, Darlington

St Teresa's Hospice, Pierremont

Pierremont Crescent, Pierremont

Dene Grove, Pierremont

Cockerton Library, Cockerton

Brinkburn Road, Cockerton

Laing Street, Cockerton

Auckland Oval, Cockerton

Beck House, Faverdale

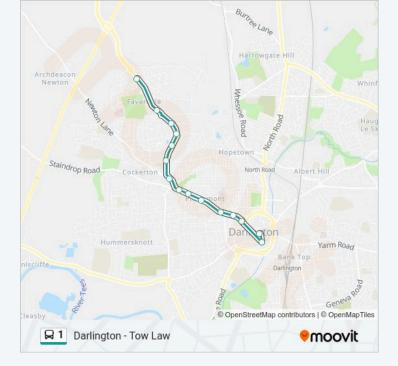
Westgate Crescent, Faverdale

John Fowler Way, West Park

1 bus Time Schedule West Park Route Timetable:

Sunday	Not Operational
Monday	22:10 - 23:10
Tuesday	22:10 - 23:10
Wednesday	22:10 - 23:10
Thursday	22:10 - 23:10
Friday	22:10 - 23:10
Saturday	22:10 - 23:10

1 bus Info Direction: West Park Stops: 15 Trip Duration: 10 min Line Summary:



1 bus time schedules and route maps are available in an offline PDF at moovitapp.com. Use the Moovit App to see live bus times, train schedule or subway schedule, and step-by-step directions for all public transit in North East and Cumbria.

© 2024 Moovit - All Rights Reserved