

Eastham Rake

Get The App

The 38A bus line (Eastham Rake) has 4 routes. For regular weekdays, their operation hours are: (1) Eastham Rake: 20:50(2) New Ferry: 19:40 - 23:42(3) Saughall Massie: 22:30(4) West Kirby: 18:46 - 21:47 Use the Moovit App to find the closest 38A bus station near you and find out when is the next 38A bus arriving.

Direction: Eastham Rake

105 stops

VIEW LINE SCHEDULE

West Kirby Station (Stop B)

Lingdale Road

West Lodge Drive

Graham Road

Winnington Road

Morpeth Road

Hoylake Station (Stop B)

Alderley Road

Shaw Street

Manor Road Station (Stop A)

Bertram Drive

Bertram Drive

Brosters Lane

Meols Station (Stop A)

Barn Hey Crescent

Greenfield Kennels

Millhouse Lane

Acton Lane

Poplar Farm Close

Kingfisher Way

Brookside Crescent

38A bus Time Schedule

Eastham Rake Route Timetable:

Sunday	08:52 - 20:52
Monday	20:50
Tuesday	20:50
Wednesday	20:50
Thursday	20:50
Friday	20:50
Saturday	20:37

38A bus Info

Direction: Eastham Rake

Stops: 105

Trip Duration: 101 min

Line Summary:

Carnsdale Road Sandbrook Lane Cherry Tree Road Fender View Road Hopfield Road Oxholme Close Reeds Lane Bidston Station (Stop A) Compton Road Hurrell Road **Gautby Road** Egan Road Sumner Road Lansdowne Road Flaybrick Close **Bidston Avenue** Tollemache Road Alderley Avenue St Albans Road Ashville Road Park Road West St Hughs Close Francis Avenue Paterson Street **Bentinck Street**

Garden Hey Road

Westbrook Road

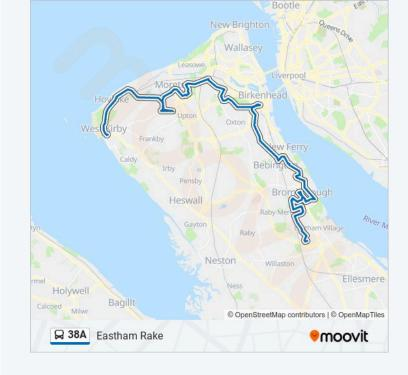
Bermuda Road

Joan Avenue

Rosslyn Drive

Knutsford Road

Meadowbrook Road



Elm Street
Birkenhead
Catherine Street (Stop D)
Maple Street
Elm Grove
Victoria Road
Harrowby Road
Elm Road
Prenton Road East
St Georges Avenue
Allcot Avenue
Birkett Road
Woodland Road
Town Lane
College Drive
Bebington Station (Stop B)
Sandringham Close
Bebington Road
Beaconsfield Road
Portbury Close
Shore Drive
Bromborough Pool Village
Thermal Road
Crossways
Croft Retail Park
Bromborough Retail Park
Plantation Road
Pilgrims
Hardknott Road
Spital Road
Croft Avenue East
Stanhope Drive

The Cross Oteley Avenue Mark Rake Belmont Avenue Bromborough Rake Station (Stop B) The Avenue Ashfield Road Forwood Road Neville Road Allport Road **Brancote Gardens** Westminster Drive Bromborough Station (Stop E) The Woodcotes Langfield Grove Heygarth Road Lyndale Avenue Archers Green Hatton Avenue Clifton Avenue

Direction: New Ferry

71 stops
VIEW LINE SCHEDULE

West Kirby Station (Stop B)

Lingdale Road

West Lodge Drive

Graham Road

Winnington Road

Morpeth Road

Hoylake Station (Stop B)

Alderley Road

Shaw Street

38A bu	ıs Time	Sche	dule
--------	---------	------	------

New Ferry Route Timetable:

,	
Sunday	21:52 - 22:52
Monday	19:40 - 23:42
Tuesday	19:40 - 23:42
Wednesday	19:40 - 23:42
Thursday	19:40 - 23:42
Friday	19:40 - 23:42
Saturday	19:31 - 23:37

38A bus Info

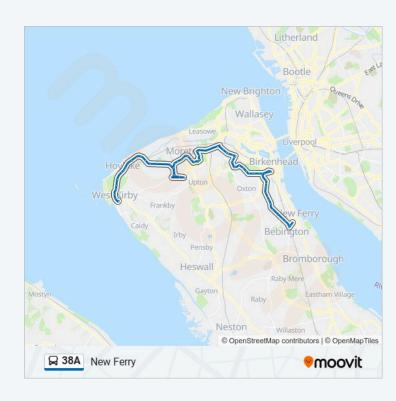
Direction: New Ferry

Stops: 71

Bertram Drive Bertram Drive **Brosters Lane** Meols Station (Stop A) Barn Hey Crescent Greenfield Kennels Millhouse Lane Acton Lane Poplar Farm Close Kingfisher Way **Brookside Crescent** Garden Hey Road Westbrook Road Bermuda Road Meadowbrook Road Joan Avenue Rosslyn Drive **Knutsford Road** Carnsdale Road Sandbrook Lane Cherry Tree Road Fender View Road Hopfield Road Oxholme Close Reeds Lane Bidston Station (Stop A) Compton Road Hurrell Road **Gautby Road** Egan Road Sumner Road

Manor Road Station (Stop A)

Trip Duration: 63 min **Line Summary:**



Lansdowne Road
Flaybrick Close
Bidston Avenue
Tollemache Road
Alderley Avenue
St Albans Road
Ashville Road
Park Road West
St Hughs Close
Francis Avenue
Paterson Street
Bentinck Street
Elm Street
Birkenhead
Catherine Street (Stop D)
Maple Street
Elm Grove
Victoria Road
Harrowby Road
Elm Road
Prenton Road East
St Georges Avenue
Allcot Avenue
Birkett Road
Woodland Road
Town Lane
College Drive
Bebington Station (Stop B)
Sandringham Close
Bebington Road

38A bus Time Schedule Saughall Massie Route Timetable:

Direction: Saughall Massie

Clifton Avenue
Delamere Avenue
Calveley Avenue
Eastham Rake
Eastham Village Road
Church Lane
Vicarage Row
St David Road
Carlett Boulevard
Bridle Road
Mill Park Drive
Glenburn Avenue
Eastham Rake
Sutherland Drive
Gorsefield Avenue
Appleby Grove
Bromborough Station (Stop D)
Bromborough Station (Stop C)
Brancote Gardens
Allport Road
Meadowside Road
Hawthorn Lane
Dawpool Drive
The Avenue
Bromborough Rake Station (Stop A)
Belmont Avenue
Palatine Road
Ludlow Grove
The Cross
Mark Rake
Croft Avenue

VIEW LINE SCHEDULE

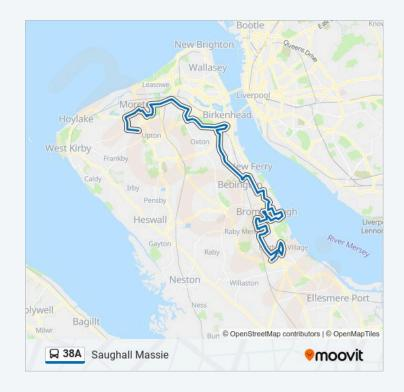
Sunday	22:35
Monday	22:30
Tuesday	22:30
Wednesday	22:30
Thursday	22:30
Friday	22:30
Saturday	22:22

38A bus Info

Direction: Saughall Massie

Stops: 95

Trip Duration: 94 min Line Summary:



Hardknott Road	
Pilgrims	
Bromborough Retail Park	
Croft Retail Park	
Terminus Road	
Eastern Avenue	
Bromborough Pool Village	
New Chester Road	
Shore Drive	
Willowbank Road	
Circular Drive	
Boundary Road	
Brook Street	
Bebington Station (Stop A)	
College Drive	
Town Lane	
Kings Lane	
Birkett Road	
Allcot Avenue	
Mount Road	
Stuart Road	
North Road	
St Catherine's Gardens	
Aspendale Road	
Whetstone Lane	
Maple Street	
Quarry Bank	
Whetstone Lane	
Clifton Crescent	
Birkenhead	
Catherine Street (Stop B)	
Cole Street	

St Helens Close
Slatey Road
Egerton Road
St Albans Road
Shrewsbury Road
Foxglove Road
Bidston Avenue
Flaybrick Close
Arkle Road
Challis Street
Hoblyn Road
Hurrell Road
Bidston Village Road
Bidston Station (Stop B)
Reeds Lane
Oxholme Close
Sedgefield Road
Farmfield Grove
Cherry Tree Road
Sandbrook Lane
Wyvern Road
Glebelands Road
Chadwick Street
Rosslyn Drive
Borrowdale Road
Cobham Road
Ely Avenue
Acton Lane
Acton Lane
Poplar Farm Close
Kingfisher Way
Brookside Crescent

Direction: West Kirby

115 stops

VIEW LINE SCHEDULE

Clifton Avenue

Delamere Avenue

Calveley Avenue

Eastham Rake

Eastham Village Road

Church Lane

Vicarage Row

St David Road

Carlett Boulevard

Bridle Road

Mill Park Drive

Glenburn Avenue

Eastham Rake

Sutherland Drive

Gorsefield Avenue

Appleby Grove

Bromborough Station (Stop D)

Bromborough Station (Stop C)

Brancote Gardens

Allport Road

Meadowside Road

Hawthorn Lane

Dawpool Drive

The Avenue

Bromborough Rake Station (Stop A)

Belmont Avenue

Palatine Road

Ludlow Grove

The Cross

38A bus Time Schedule

West Kirby Route Timetable:

Sunday	07:35 - 21:35
Monday	18:46 - 21:47
Tuesday	18:46 - 21:47
Wednesday	18:46 - 21:47
Thursday	18:46 - 21:47
Friday	18:46 - 21:47
Saturday	18:36 - 21:42

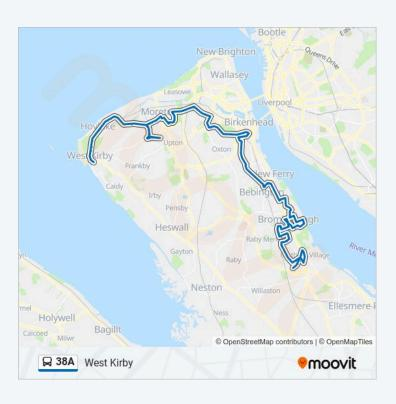
38A bus Info

Direction: West Kirby

Stops: 115

Trip Duration: 113 min

Line Summary:



Mark Rake
Croft Avenue
Hardknott Road
Pilgrims
Bromborough Retail Park
Croft Retail Park
Terminus Road
Eastern Avenue
Bromborough Pool Village
New Chester Road
Shore Drive
Willowbank Road
Circular Drive
Boundary Road
Brook Street
Bebington Station (Stop A)
College Drive
Town Lane
Kings Lane
Birkett Road
Allcot Avenue
Mount Road
Stuart Road
North Road
St Catherine's Gardens
Aspendale Road
Whetstone Lane
Maple Street
Quarry Bank
Whetstone Lane
Clifton Crescent
Birkenhead

Catherine Street (Stop B)	
Cole Street	
St Helens Close	
Slatey Road	
Egerton Road	
St Albans Road	
Shrewsbury Road	
Foxglove Road	
Bidston Avenue	
Flaybrick Close	
Arkle Road	
Challis Street	
Hoblyn Road	
Hurrell Road	
Bidston Village Road	
Bidston Station (Stop B)	
Reeds Lane	
Oxholme Close	
Sedgefield Road	
Farmfield Grove	
Cherry Tree Road	
Sandbrook Lane	
Wyvern Road	
Glebelands Road	
Chadwick Street	
Rosslyn Drive	
Borrowdale Road	
Cobham Road	
Ely Avenue	
Acton Lane	
Acton Lane	
Poplar Farm Close	

Kingfisher Way
Brookside Crescent
Girtrell Road
Garden Hey Road
Westbrook Road
Garden Hey Road
Greenfield Kennels
Heron Road
Meols Station (Stop B)
Banks Avenue
Bertram Drive
Bertram Drive
Manor Road Station (Stop B)
Melrose Avenue
Alderley Road
Hoylake Station (Stop A)
Morpeth Road
Winnington Road
Graham Road
West Lodge Drive
Bridge Road
West Kirby Station (Stop A)

38A bus time schedules and route maps are available in an offline PDF at moovitapp.com. Use the Moovit App to see live bus times, train schedule or subway schedule, and step-by-step directions for all public transit in North West.

© 2024 Moovit - All Rights Reserved