# **MOOVIL** 34 time schedule & line map

# **Guildford - Camberley**

The 34 line (Guildford - Camberley) has 5 routes. For regular weekdays, their operation hours are: (1) Camberley: 05:10 - 21:10(2) Guildford: 05:27 - 22:50(3) Knaphill: 17:40(4) Lightwater: 16:30 - 23:20(5) Woking: 21:10 Use the Moovit App to find the closest 34 station near you and find out when is the next 34 arriving.

# **Direction: Camberley**

67 stops VIEW LINE SCHEDULE

Friary Bus Station

Queen's Road, Guildford

Guildford College, Guildford

Stoke Bridges, Bellfields

School Close, Bellfields

Old Farm Road, Slyfield Green

Parrot Court, Slyfield Green

Woodlands Road, Slyfield Green

Stringer's Avenue, Jacobs Well

Whitmoor Lane, Sutton Green

Maybourne Rise, Mayford

Cricket Pitch, Westfield

Westfield Common, Westfield

Apers Avenue, Westfield

Vicarage Road, Westfield

Kingfield Green, Kingfield

Leisure Centre, Kingfield

Midhope Road, Woking

York Road, Woking

Town Quay, Woking

Board School Road, Woking

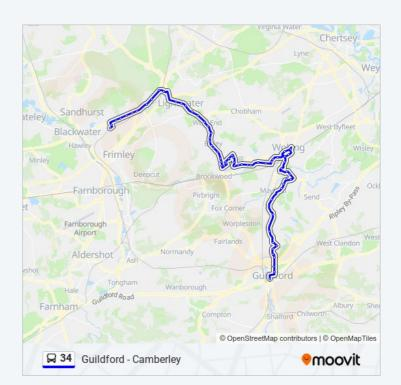
Woking Railway Station, Woking

# 34 Time Schedule

Camberley Route Timetable:

Sunday	07:10 - 18:10
Monday	05:10 - 21:10
Tuesday	05:10 - 21:10
Wednesday	05:10 - 21:10
Thursday	05:10 - 21:10
Friday	05:10 - 21:10
Saturday	05:20 - 21:10

34 Info Direction: Camberley Stops: 67 Trip Duration: 97 min Line Summary:



High Street Link Road, Woking Kingsway, Woking Bridge Barn Lane, Woking The Triangle, Woking St John's Rise, St Johns St James Close, St Johns Co-Op, St Johns Health Centre, St Johns Raglan Road, St Johns The Surrey, Knaphill Queenswood Road, Knaphill Northwood Avenue, Knaphill Queen's Road, Knaphill Shops, Knaphill The Vyne Health Centre, Knaphill Alexandra Place, Knaphill Cavell Way, Knaphill Sainsbury'S, Knaphill Oak Tree Road, Knaphill Chobham Road, Knaphill Limecroft Road, Knaphill Foxleigh Grange, Bisley Queens Road, Bisley Arethusa Way, Bisley Hen And Chickens, Bisley School Close, Bisley Oldhouse Lane, Bisley Fellow Green, West End The Inn, West End Gordon's School, West End Blackstroud Lane West, Lightwater War Memorial, Lightwater

Lovells Close, Lightwater

The Avenue, Lightwater Bagshot Green, Bagshot Bagshot Square, Bagshot Waterers Way, Bagshot Vaterers Way, Bagshot Pennyhill Park, Bagshot Little Paddock, Camberley Fire Station, Camberley Middleton Road, Camberley Middleton Road, Camberley Portesbery Hill Drive, Camberley Knoll Road, Camberley Pembroke Broadway, Camberley

#### **Direction: Guildford**

71 stops VIEW LINE SCHEDULE

Pembroke Broadway, Camberley Knoll Road, Camberley Portesbery Hill Drive, Camberley Knightsbridge Road, Camberley Middleton Road, Camberley Fire Station, Camberley

Little Paddock, Camberley

Pennyhill Park, Bagshot

Waterers Way, Bagshot

Bagshot Square, Bagshot

Bagshot Green, Bagshot

The Avenue, Lightwater

Lovells Close, Lightwater

War Memorial, Lightwater

Blackstroud Lane West, Lightwater

Gordon's School, West End

The Inn, West End

## **34 Time Schedule** Guildford Route Timetable:

Sunday	07:09 - 21:47
Monday	05:27 - 22:50
Tuesday	05:27 - 22:50
Wednesday	05:27 - 22:50
Thursday	05:27 - 22:50
Friday	05:27 - 22:50
Saturday	05:42 - 22:50

34 Info Direction: Guildford Stops: 71 Trip Duration: 97 min Line Summary: Fellow Green, West End

Oldhouse Lane, Bisley

School Close, Bisley

Hen And Chickens, Bisley

Arethusa Way, Bisley

Queens Road, Bisley

Foxleigh Grange, Bisley

Limecroft Road, Knaphill

Chobham Road, Knaphill

Oak Tree Road, Knaphill

Sainsbury'S, Knaphill

Cavell Way, Knaphill

Alexandra Place, Knaphill

The Vyne Health Centre, Knaphill

Shops, Knaphill

Queen's Road, Knaphill

Northwood Avenue, Knaphill

Queenswood Road, Knaphill

The Surrey, Knaphill

Raglan Road, St Johns

Crematorium, St Johns

Health Centre, St Johns

Co-Op, St Johns

- St James Close, St Johns
- St John's Rise, St Johns

The Triangle, Woking

Bridge Barn Lane, Woking

Kingsway, Woking

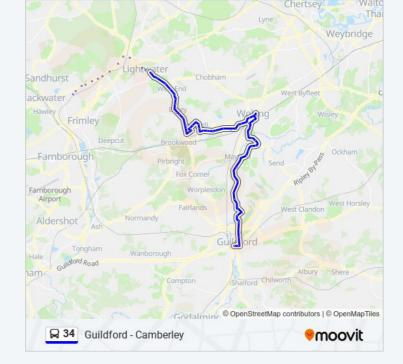
Church Street West, Woking

Town Quay, Woking

Board School Road, Woking

Woking Railway Station, Woking

High Street Link Road, Woking



York Road, Woking Claremont Avenue, Woking Leisure Centre, Kingfield Kingfield Green, Kingfield Vicarage Road, Westfield Apers Avenue, Westfield Westfield Common, Westfield Cricket Pitch, Westfield Maybourne Rise, Mayford Whitmoor Lane, Sutton Green Stringer's Avenue, Jacobs Well White House Lane, Jacobs Well Woodlands Road, Slyfield Green Parrot Court, Slyfield Green Old Farm Road, Slyfield Green School Close, Bellfields Stoke Bridges, Bellfields Guildford College, Guildford Queen's Road, Guildford Library, Guildford Friary Bus Station

Direction: Knaphill 40 stops VIEW LINE SCHEDULE

Friary Bus Station	
Queen's Road, Guildford	
Guildford College, Guildford	
Stoke Bridges, Bellfields	
School Close, Bellfields	
Old Farm Road, Slyfield Green	
Parrot Court, Slyfield Green	

Woodlands Road, Slyfield Green

#### 34 Time Schedule

Knaphill Route Timetable:

Sunday	17:40	
Monday	Not Operational	
Tuesday	Not Operational	
Wednesday	Not Operational	
Thursday	Not Operational	
Friday	Not Operational	
Saturday	Not Operational	

Stringer's Avenue, Jacobs Well Whitmoor Lane, Sutton Green Maybourne Rise, Mayford Cricket Pitch, Westfield Westfield Common, Westfield Apers Avenue, Westfield Vicarage Road, Westfield Vicarage Road, Westfield Leisure Centre, Kingfield Leisure Centre, Kingfield Midhope Road, Woking York Road, Woking Town Quay, Woking Board School Road, Woking Woking Railway Station, Woking

Kingsway, Woking

Bridge Barn Lane, Woking

The Triangle, Woking

St John's Rise, St Johns

St James Close, St Johns

Co-Op, St Johns

Health Centre, St Johns

Raglan Road, St Johns

The Surrey, Knaphill

Queenswood Road, Knaphill

Northwood Avenue, Knaphill

Queen's Road, Knaphill

Shops, Knaphill

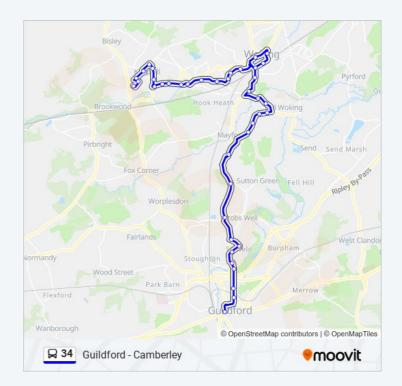
The Vyne Health Centre, Knaphill

Alexandra Place, Knaphill

Cavell Way, Knaphill

Sainsbury'S, Knaphill

Direction: Knaphill Stops: 40 Trip Duration: 61 min Line Summary:



### **Direction: Lightwater**

54 stops VIEW LINE SCHEDULE

Friary Bus Station Queen's Road, Guildford Guildford College, Guildford Stoke Bridges, Bellfields School Close, Bellfields Old Farm Road, Slyfield Green Parrot Court, Slyfield Green Woodlands Road, Slyfield Green Stringer's Avenue, Jacobs Well Whitmoor Lane, Sutton Green Maybourne Rise, Mayford Cricket Pitch, Westfield Westfield Common, Westfield Apers Avenue, Westfield Vicarage Road, Westfield Kingfield Green, Kingfield Leisure Centre, Kingfield Midhope Road, Woking York Road, Woking Town Quay, Woking Board School Road, Woking Woking Railway Station, Woking High Street Link Road, Woking Kingsway, Woking Bridge Barn Lane, Woking The Triangle, Woking St John's Rise, St Johns St James Close, St Johns

Co-Op, St Johns

34 Time Schedule

Lightwater Route Timetable:

Sunday	19:10 - 20:10
Monday	16:30 - 23:20
Tuesday	16:30 - 23:20
Wednesday	16:30 - 23:20
Thursday	16:30 - 23:20
Friday	16:30 - 23:20
Saturday	16:10 - 23:20

34 Info Direction: Lightwater Stops: 54 Trip Duration: 65 min Line Summary:



Health Centre, St Johns Raglan Road, St Johns The Surrey, Knaphill Queenswood Road, Knaphill Northwood Avenue, Knaphill Queen's Road, Knaphill Shops, Knaphill The Vyne Health Centre, Knaphill Alexandra Place, Knaphill Cavell Way, Knaphill Sainsbury'S, Knaphill Oak Tree Road, Knaphill Chobham Road, Knaphill Limecroft Road, Knaphill Foxleigh Grange, Bisley Queens Road, Bisley Arethusa Way, Bisley Hen And Chickens, Bisley School Close, Bisley Oldhouse Lane, Bisley Fellow Green, West End The Inn, West End Gordon's School, West End Blackstroud Lane West, Lightwater War Memorial, Lightwater

Direction: Woking 22 stops VIEW LINE SCHEDULE

Friary Bus Station Queen's Road, Guildford Guildford College, Guildford Stoke Bridges, Bellfields

## **34 Time Schedule** Woking Route Timetable:

Sunday	21:10	
Monday	Not Operational	
Tuesday	Not Operational	
Wednesday	Not Operational	
Thursday	Not Operational	
Friday	Not Operational	

School Close, Bellfields	Saturday	Not Operational
Old Farm Road, Slyfield Green		
Parrot Court, Slyfield Green		
Woodlands Road, Slyfield Green	34 Info Direction: Woking	
Stringer's Avenue, Jacobs Well	Stops: 22 Trip Duration: 32 min	
Whitmoor Lane, Sutton Green	Line Summary:	
Maybourne Rise, Mayford		
Cricket Pitch, Westfield	Bisley	
Westfield Common, Westfield	Knaphill	Ig Wisley Pyrford
Apers Avenue, Westfield	Brookwood Hook Heath	Woking
Vicarage Road, Westfield	Pirbright	Send Send Marsh
Kingfield Green, Kingfield	Fox Corner Sutton Gre	21/285
Leisure Centre, Kingfield	Worplesdon Cobs Weil	Ripley 51
Midhope Road, Woking	Fairlands	urpham West Clandon East Clandon
York Road, Woking	Wood Street Park Barn	Canoon
Town Quay, Woking	d Gutoford	Merrow
Board School Road, Woking		OpenStreetMap contributors   © OpenMapTiles
Woking Railway Station, Woking	Guildford - Camberley	♥moovit

34 time schedules and route maps are available in an offline PDF at moovitapp.com. Use the Moovit App to see live bus times, train schedule or subway schedule, and step-by-step directions for all public transit in London.

© 2024 Moovit - All Rights Reserved