# **MOOVIL** 601 bus time schedule & line map



Borehamwood - Welwyn Garden City [The Alban Way]

The 601 bus line (Borehamwood - Welwyn Garden City [The Alban Way]) has 6 routes. For regular weekdays, their operation hours are:

(1) Borehamwood: 06:10 - 19:00(2) Hatfield Business Park: 18:50 - 19:30(3) Hatfield Business Park: 08:15 - 18:20(4) St Albans: 06:10 - 15:40(5) St Albans: 08:35 - 17:35(6) Welwyn Garden City: 05:55 - 17:15

Use the Moovit App to find the closest 601 bus station near you and find out when is the next 601 bus arriving.

Direction: Borehamwood 76 stops VIEW LINE SCHEDULE

Bus Station, Welwyn Garden City

Waitrose, Welwyn Garden City

Broadwater Road, Welwyn Garden City

Hyde Way, Welwyn Garden City

Penn Way, Welwyn Garden City

Broadwater Crescent, Welwyn Garden City

Longcroft Green, Welwyn Garden City

Stanborough Close, Welwyn Garden City

Park, Stanborough

Lakes, Stanborough

Fielder Centre North, Hatfield Business Park

Computacenter, Hatfield Business Park

Gypsy Moth Avenue, Hatfield Business Park

Eisai, Hatfield Business Park

Uh De Havilland Campus, Hatfield Business Park

Ellenbrook Lane, Ellenbrook

Great Nast Hyde, Ellenbrook

Smallford Roundabout, Smallford

Lyon Way, Oaklands

Acrewood Way, Oaklands

**601 bus Time Schedule** Borehamwood Route Timetable:

| Sunday    | Not Operational |
|-----------|-----------------|
| Monday    | 06:10 - 19:00   |
| Tuesday   | 06:10 - 19:00   |
| Wednesday | 06:10 - 19:00   |
| Thursday  | 06:10 - 19:00   |
| Friday    | 06:10 - 19:00   |
| Saturday  | 07:27 - 18:39   |

601 bus Info Direction: Borehamwood Stops: 76 Trip Duration: 92 min Line Summary: Ryecroft Court, Oaklands

Colney Heath Lane, Oaklands

Wynches Farm Drive, Oaklands

Oakwood Drive, Fleetville

Ashley Road, Fleetville

Morrisons, Fleetville

Harlesden Road, Fleetville

Cemetery, Fleetville

Granville Road, St Albans

St Albans City Railway Station, St Albans

Alban City School, St Albans

St Peter's Street, St Albans

Town Hall, St Albans

Abbey, St Albans

Belmont Hill, St Albans

St Albans Abbey Railway Station, St Albans

Griffiths Way, Cottonmill

Wilshere Avenue, Cottonmill

Doggetts Way, Cottonmill

Vesta Avenue, St Julians

North Orbital Road, Park Street

Mount Drive, Park Street

Park Street Railway Station, Park Street

War Memorial, Park Street

Curo Park, Frogmore

Minster Court, Frogmore

The Red Cow Ph, Frogmore

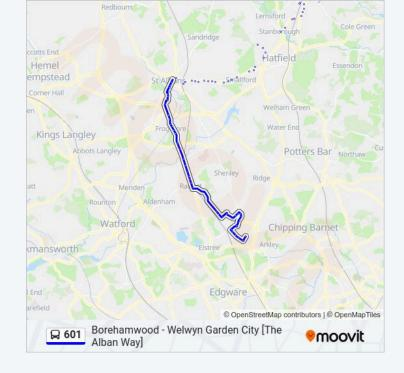
Old Parkbury Lane, Colney Street

Bridgefoot Cottages, Colney Street

Hill Farm, Radlett

Kitswell Way, Radlett

Goodyers Avenue, Radlett



The Grove, Radlett Recreation Ground, Radlett Post Office, Radlett Wetherby Road, Borehamwood Stevenage Crescent, Borehamwood Anthony Road Catterick Way Warenford Way, Borehamwood Aberford Road, Borehamwood Fountain Court, Borehamwood Caishowe Road, Borehamwood Delamere Road, Borehamwood Hertswood School, Borehamwood Thrift Farm Lane, Borehamwood Meadow Road, Borehamwood Elstree Studios (Nr) Tesco (A) Furzehill Road (F) Mildred Avenue, Borehamwood Oakwood Avenue, Borehamwood Summerswood Primary School, Borehamwood Cranes Way, Borehamwood **Cleveland Crescent** Ripon Park

Direction: Hatfield Business Park 71 stops VIEW LINE SCHEDULE

**Ripon Park** 

Thornbury Gardens, Borehamwood

Oak Farm, Borehamwood

Summerswood Primary School, Borehamwood

Oakwood Avenue, Borehamwood

#### 601 bus Time Schedule

Hatfield Business Park Route Timetable:

| Sunday    | Not Operational |
|-----------|-----------------|
| Monday    | 18:50 - 19:30   |
| Tuesday   | 18:50 - 19:30   |
| Wednesday | 18:50 - 19:30   |
| Thursday  | 18:50 - 19:30   |
| Friday    | 18:50 - 19:30   |

Baptist Church, Borehamwood

Furzehill Road (G)

Tesco (B)

Elstree Studios

Meadow Road, Borehamwood

Thrift Farm Lane, Borehamwood

Hertswood School, Borehamwood

Oddesey Road, Borehamwood

Delamere Road, Borehamwood

Caishowe Road, Borehamwood

Fountain Court, Borehamwood

Aberford Road, Borehamwood

Warenford Way, Borehamwood

Catterick Way

Anthony Road, Borehamwood

Stevenage Crescent, Borehamwood

Wetherby Road, Borehamwood

Highfield House, Radlett

Craigweil Avenue, Radlett

Post Office, Radlett

Recreation Ground, Radlett

The Grove, Radlett

Goodyers Avenue, Radlett

Kitswell Way, Radlett

Hill Farm, Radlett

Bridgefoot Cottages, Colney Street

Old Parkbury Lane, Colney Street

The Red Cow Ph, Frogmore

Hyde Lane, Frogmore

Minster Court, Frogmore

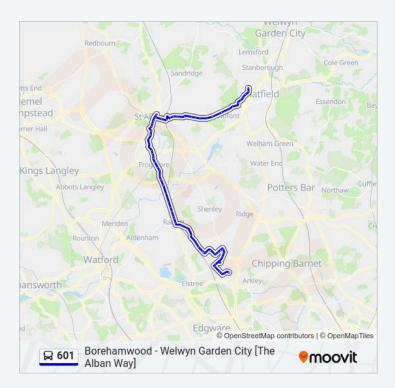
Curo Park, Frogmore

War Memorial, Park Street

Saturday

07:20 - 18:25

601 bus Info Direction: Hatfield Business Park Stops: 71 Trip Duration: 73 min Line Summary:



Park Street Railway Station, Park Street Mount Drive, Park Street North Orbital Road, Park Street Vesta Avenue, St Julians Doggetts Way, Cottonmill Maynard Drive, Cottonmill Wilshere Avenue, Cottonmill Griffiths Way, Cottonmill St Albans Abbey Railway Station, St Albans Belmont Hill, St Albans Abbey, St Albans Town Hall, St Albans St Peter's Street, St Albans St Peter's Street, St Albans Police Station, St Albans Lattimore Road, St Albans St Albans City Railway Station, St Albans The Crown Ph, St Albans Cemetery, Fleetville Harlesden Road, Fleetville Morrisons, Fleetville Ashley Road, Fleetville Oakwood Drive, Fleetville Wynches Farm Drive, Oaklands Colney Heath Lane, Oaklands Ryecroft Court, Oaklands Acrewood Way, Oaklands Three Horseshoes Ph, Smallford Great Nast Hyde, Ellenbrook Uh De Havilland Campus, Hatfield Business Park Albatross Way, Hatfield Business Park Eisai, Hatfield Business Park

Hearle Way, Hatfield Business Park

Bus Garage, Hatfield Business Park

## Direction: Hatfield Business Park 15 stops VIEW LINE SCHEDULE

Bus Station, Welwyn Garden City

- Waitrose, Welwyn Garden City
- Broadwater Road, Welwyn Garden City
- Hyde Way, Welwyn Garden City
- Penn Way, Welwyn Garden City

Broadwater Crescent, Welwyn Garden City

Longcroft Green, Welwyn Garden City

Stanborough Close, Welwyn Garden City

- Park, Stanborough
- Lakes, Stanborough
- Fielder Centre North, Hatfield Business Park
- Computacenter, Hatfield Business Park
- Gypsy Moth Avenue, Hatfield Business Park
- Eisai, Hatfield Business Park
- Uh De Havilland Campus, Hatfield Business Park

#### 601 bus Time Schedule

Hatfield Business Park Route Timetable:

| Sunday    | Not Operational |
|-----------|-----------------|
| Monday    | 08:15 - 18:20   |
| Tuesday   | 08:15 - 18:20   |
| Wednesday | 08:15 - 18:20   |
| Thursday  | 08:15 - 18:20   |
| Friday    | 08:15 - 18:20   |
| Saturday  | Not Operational |

601 bus Info Direction: Hatfield Business Park Stops: 15 Trip Duration: 20 min Line Summary:



# 601 bus Time Schedule

St Albans Route Timetable:

| Sunday | Not Operational |
|--------|-----------------|
| Monday | 06:10 - 15:40   |

Direction: St Albans 32 stops VIEW LINE SCHEDULE

Bus Station, Welwyn Garden City

| Waitrose, Welwyn Garden City                   |
|--|
| Broadwater Road, Welwyn Garden City            |
| Hyde Way, Welwyn Garden City                   |
| Penn Way, Welwyn Garden City                   |
| Broadwater Crescent, Welwyn Garden City        |
| Longcroft Green, Welwyn Garden City            |
| Stanborough Close, Welwyn Garden City          |
| Park, Stanborough                              |
| Lakes, Stanborough                             |
| Fielder Centre North, Hatfield Business Park   |
| Computacenter, Hatfield Business Park          |
| Gypsy Moth Avenue, Hatfield Business Park      |
| Eisai, Hatfield Business Park                  |
| Uh De Havilland Campus, Hatfield Business Park |
| Ellenbrook Lane, Ellenbrook                    |
| Great Nast Hyde, Ellenbrook                    |
| Smallford Roundabout, Smallford                |
| Lyon Way, Oaklands                             |
| Acrewood Way, Oaklands                         |
| Ryecroft Court, Oaklands                       |
| Colney Heath Lane, Oaklands                    |
| Wynches Farm Drive, Oaklands                   |
| Oakwood Drive, Fleetville                      |
| Ashley Road, Fleetville                        |
| Morrisons, Fleetville                          |
| Harlesden Road, Fleetville                     |
| Cemetery, Fleetville                           |
| Granville Road, St Albans                      |
| St Albans City Railway Station, St Albans      |
| Alban City School, St Albans                   |
| St Peter's Street, St Albans                   |

| Tuesday   | 06:10 - 15:40   |
|-----------|-----------------|
| Wednesday | 06:10 - 15:40   |
| Thursday  | 06:10 - 15:40   |
| Friday    | 06:10 - 15:40   |
| Saturday  | Not Operational |

601 bus Info Direction: St Albans Stops: 32 Trip Duration: 45 min Line Summary:



601 bus Time Schedule

### Direction: St Albans 50 stops <u>VIEW LINE SCHEDULE</u>

#### **Ripon Park**

Thornbury Gardens, Borehamwood Oak Farm, Borehamwood Summerswood Primary School, Borehamwood Oakwood Avenue, Borehamwood Baptist Church, Borehamwood Furzehill Road (G) Tesco (B) Elstree Studios Meadow Road, Borehamwood Thrift Farm Lane, Borehamwood Hertswood School, Borehamwood Oddesey Road, Borehamwood Delamere Road, Borehamwood Caishowe Road, Borehamwood

Aberford Road, Borehamwood

Warenford Way, Borehamwood

Catterick Way

Anthony Road, Borehamwood

Stevenage Crescent, Borehamwood

Wetherby Road, Borehamwood

Highfield House, Radlett

Craigweil Avenue, Radlett

Post Office, Radlett

Recreation Ground, Radlett

The Grove, Radlett

Goodyers Avenue, Radlett

Kitswell Way, Radlett

Hill Farm, Radlett

St Albans Route Timetable:

| Sunday    | Not Operational |
|-----------|-----------------|
| Monday    | Not Operational |
| Tuesday   | Not Operational |
| Wednesday | Not Operational |
| Thursday  | Not Operational |
| Friday    | Not Operational |
| Saturday  | 08:35 - 17:35   |

601 bus Info Direction: St Albans Stops: 50 Trip Duration: 49 min Line Summary:



| Bridgefoot Cottages, Colney Street   |
|--|
| Old Parkbury Lane, Colney Street   |
| The Red Cow Ph, Frogmore   |
| Hyde Lane, Frogmore  |
| Minster Court, Frogmore  |
| Curo Park, Frogmore  |
| War Memorial, Park Street  |
| Park Street Railway Station, Park Street   |
| Mount Drive, Park Street   |
| North Orbital Road, Park Street  |
|  |
| Vesta Avenue, St Julians   |
| Vesta Avenue, St Julians<br>Doggetts Way, Cottonmill   |
|  |
| Doggetts Way, Cottonmill   |
| Doggetts Way, Cottonmill<br>Maynard Drive, Cottonmill  |
| Doggetts Way, Cottonmill<br>Maynard Drive, Cottonmill<br>Wilshere Avenue, Cottonmill   |
| Doggetts Way, Cottonmill<br>Maynard Drive, Cottonmill<br>Wilshere Avenue, Cottonmill<br>Griffiths Way, Cottonmill  |
| Doggetts Way, Cottonmill<br>Maynard Drive, Cottonmill<br>Wilshere Avenue, Cottonmill<br>Griffiths Way, Cottonmill<br>St Albans Abbey Railway Station, St Albans  |
| Doggetts Way, Cottonmill<br>Maynard Drive, Cottonmill<br>Wilshere Avenue, Cottonmill<br>Griffiths Way, Cottonmill<br>St Albans Abbey Railway Station, St Albans<br>Belmont Hill, St Albans                     |
| Doggetts Way, Cottonmill<br>Maynard Drive, Cottonmill<br>Wilshere Avenue, Cottonmill<br>Griffiths Way, Cottonmill<br>St Albans Abbey Railway Station, St Albans<br>Belmont Hill, St Albans<br>Abbey, St Albans |

# Direction: Welwyn Garden City 84 stops <u>VIEW LINE SCHEDULE</u>

#### **Ripon Park**

Thornbury Gardens, Borehamwood

Oak Farm, Borehamwood

Summerswood Primary School, Borehamwood

Oakwood Avenue, Borehamwood

Baptist Church, Borehamwood

Furzehill Road (G)

Tesco (B)

Elstree Studios

#### 601 bus Time Schedule

Welwyn Garden City Route Timetable:

| Sunday    | Not Operational |
|-----------|-----------------|
| Monday    | 05:55 - 17:15   |
| Tuesday   | 05:55 - 17:15   |
| Wednesday | 05:55 - 17:15   |
| Thursday  | 05:55 - 17:15   |
| Friday    | 05:55 - 17:15   |
| Saturday  | Not Operational |

601 bus Info Direction: Welwyn Garden City Stops: 84 Meadow Road, Borehamwood Thrift Farm Lane, Borehamwood Hertswood School, Borehamwood Oddesey Road, Borehamwood Delamere Road, Borehamwood Caishowe Road, Borehamwood Fountain Court, Borehamwood Aberford Road, Borehamwood Warenford Way, Borehamwood Catterick Way Anthony Road, Borehamwood Stevenage Crescent, Borehamwood Wetherby Road, Borehamwood Highfield House, Radlett Craigweil Avenue, Radlett Post Office, Radlett

Recreation Ground, Radlett

The Grove, Radlett

Goodyers Avenue, Radlett

Kitswell Way, Radlett

Hill Farm, Radlett

Bridgefoot Cottages, Colney Street

Old Parkbury Lane, Colney Street

The Red Cow Ph, Frogmore

Hyde Lane, Frogmore

Minster Court, Frogmore

Curo Park, Frogmore

War Memorial, Park Street

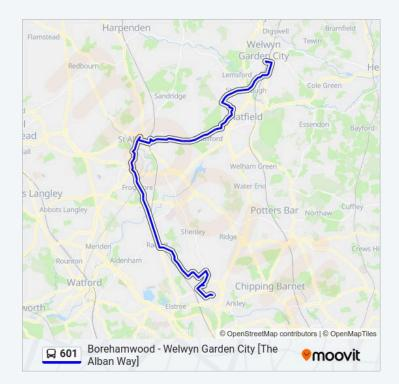
Park Street Railway Station, Park Street

Mount Drive, Park Street

North Orbital Road, Park Street

Vesta Avenue, St Julians

Trip Duration: 94 min Line Summary:



Doggetts Way, Cottonmill Maynard Drive, Cottonmill Wilshere Avenue, Cottonmill Griffiths Way, Cottonmill St Albans Abbey Railway Station, St Albans Belmont Hill, St Albans Abbey, St Albans Town Hall, St Albans St Peter's Street, St Albans Police Station, St Albans Lattimore Road, St Albans St Albans City Railway Station, St Albans The Crown Ph, St Albans Cemetery, Fleetville Harlesden Road, Fleetville Morrisons, Fleetville Ashley Road, Fleetville Oakwood Drive, Fleetville Wynches Farm Drive, Oaklands Colney Heath Lane, Oaklands Ryecroft Court, Oaklands Acrewood Way, Oaklands Three Horseshoes Ph, Smallford Great Nast Hyde, Ellenbrook Uh De Havilland Campus, Hatfield Business Park Albatross Way, Hatfield Business Park Eisai, Hatfield Business Park Hearle Way, Hatfield Business Park Bus Garage, Hatfield Business Park Gypsy Moth Avenue, Hatfield Business Park Campion Road, Hatfield Business Park Computacenter, Hatfield Business Park

Fielder Centre North, Hatfield Business Park Lakes, Stanborough Park, Stanborough Police Headquarters, Stanborough Stanborough Close, Welwyn Garden City Longcroft Green, Welwyn Garden City Broadwater Crescent, Welwyn Garden City Penn Way, Welwyn Garden City Hyde Way, Welwyn Garden City Broadwater Road, Welwyn Garden City Bus Station, Welwyn Garden City

601 bus time schedules and route maps are available in an offline PDF at moovitapp.com. Use the Moovit App to see live bus times, train schedule or subway schedule, and step-by-step directions for all public transit in London.

© 2024 Moovit - All Rights Reserved