# **MOOVIL** 222 bus time schedule & line map



## Mawson Interchange to City

The 222 bus line (Mawson Interchange to City) has 3 routes. For regular weekdays, their operation hours are: (1) City: 6:20 AM - 9:53 PM(2) Gepps Cross: 10:23 PM(3) Mawson Lakes: 6:42 AM - 11:41 PM Use the Moovit App to find the closest 222 bus station near you and find out when is the next 222 bus arriving.

### Direction: City

42 stops VIEW LINE SCHEDULE

Zone D Mawson Interchange

Stop 34L Main St - East side

Zone B Mawson Central Interchange - South side

Stop 33F Mawson Lakes Blvd - South side

Stop 33E Mawson Lakes Blvd - East side

Stop 33D Mawson Lakes Blvd - North side

Stop 33C Mawson Lakes Blvd - East side

Stop 33B Mawson Lakes Blvd - East side

Stop 33A Mawson Lakes Blvd - North East side

Stop 33 Main North Rd - South East side

Stop 32 Main North Rd - East side

Stop 31 Main North Rd - South East side

Stop 30 Main North Rd - East side

Stop 29 Main North Rd - East side

Stop 28 Main North Rd - East side

Stop 27A Main North Rd - East side

Stop 27 Main North Rd - East side

Stop 26 Main North Rd - East side

Stop 25 Main North Rd - East side

Stop 23 Main North Rd - East side

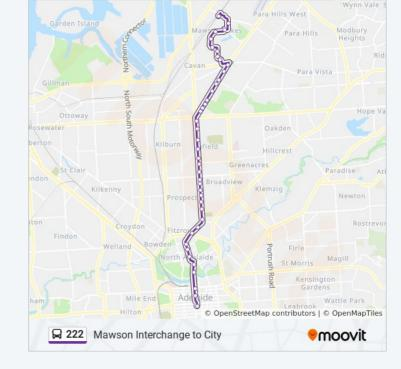
Stop 22 Main North Rd - East side

Stop 21 Main North Rd - East side

#### **222 bus Time Schedule** City Route Timetable:

Sunday	8:21 AM - 9:24 PM
Monday	6:20 AM - 9:53 PM
Tuesday	6:20 AM - 9:53 PM
Wednesday	6:20 AM - 9:53 PM
Thursday	6:20 AM - 9:53 PM
Friday	6:20 AM - 9:53 PM
Saturday	7:24 AM - 9:24 PM

222 bus Info Direction: City Stops: 42 Trip Duration: 48 min Line Summary: Stop 20 Main North Rd - East side Stop 19 Main North Rd - East side Stop 18 Main North Rd - East side Stop 17 Main North Rd - East side Stop 16 Main North Rd - East side Stop 15 Main North Rd - East side Stop 14 Main North Rd - East side Stop 13 Main North Rd - East side Stop 12 Main North Rd - East side Stop 10 Main North Rd - East side Stop 8 Main North Rd - East side Stop 7 Main North Rd - South East side Stop 6 O'Connell St - East side Stop 5 O'Connell St - East side Stop 3 O'Connell St - East side Stop 2 King William Rd - South East side Stop 1 King William Rd - East side Stop B1 King William St - East side Stop D2 King William St - East side Stop VS3 Victoria Sq - East side



#### Direction: Gepps Cross 14 stops VIEW LINE SCHEDULE

Zone D Mawson Interchange
Stop 34L Main St - East side
Zone B Mawson Central Interchange - South side
Stop 33F Mawson Lakes Blvd - South side
Stop 33E Mawson Lakes Blvd - East side
Stop 33D Mawson Lakes Blvd - North side
Stop 33C Mawson Lakes Blvd - East side
Stop 33B Mawson Lakes Blvd - East side
Stop 33A Mawson Lakes Blvd - North East side

# 222 bus Time Schedule

Gepps Cross Route Timetable:

Sunday	8:51 AM - 10:54 PM
Monday	10:23 PM
Tuesday	10:23 PM
Wednesday	10:23 PM
Thursday	10:23 PM
Friday	10:23 PM
Saturday	7:54 AM - 10:54 PM

222 bus Info Direction: Gepps Cross Stops: 14 Stop 33 Main North Rd - South East side

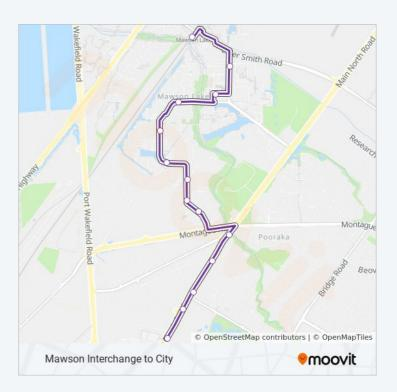
Stop 32 Main North Rd - East side

Stop 31 Main North Rd - South East side

Stop 30 Main North Rd - East side

Stop 29 Main North Rd - East side

Trip Duration: 15 min Line Summary:



#### **Direction: Mawson Lakes** 41 stops

VIEW LINE SCHEDULE

Stop VS3 Victoria Sq - East side

Stop U2 Victoria Sq - North West side

Stop W2 King William St - West side

Stop Z1 King William Road - West Side

Stop 1 King William Rd - West side

Stop 2 / Zone A King William Rd - North West side

Stop 3 O'Connell St - West side

Stop 4 O'Connell St - West side

Stop 5 O'Connell St - West side

Stop 6 O'Connell St - West side

Stop 7 Main North Rd - North West side

Stop 8 Main North Rd - West side

Stop 10 Main North Rd - West side

Stop 12 Main North Rd - West side

Stop 13 Main North Rd - West side

#### 222 bus Time Schedule

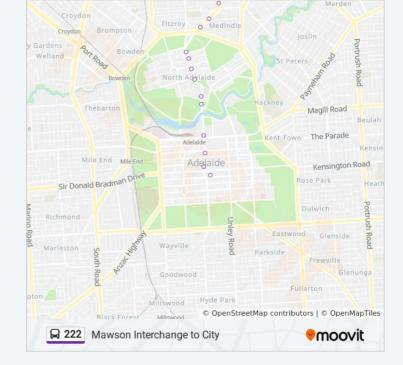
Mawson Lakes Route Timetable:

Sunday	7:17 AM - 10:13 PM
Monday	6:42 AM - 11:41 PM
Tuesday	6:42 AM - 11:41 PM
Wednesday	6:42 AM - 11:41 PM
Thursday	6:42 AM - 11:41 PM
Friday	6:42 AM - 11:41 PM
Saturday	7:17 AM - 11:13 PM

222 bus Info Direction: Mawson Lakes Stops: 41 Trip Duration: 49 min Line Summary: Stop 14 Main North Rd - West side Stop 15 Main North Rd - West side Stop 17 Main North Rd - West side Stop 18 Main North Rd - West side

Stop 19 Main North Rd - West side

- Stop 20 Main North Rd West side
- Stop 21 Main North Rd West side
- Stop 22 Main North Rd West side
- Stop 23 Main North Rd West side
- Stop 25 / Zone A Main North Rd West side
- Stop 26 Main North Rd West side
- Stop 27 Main North Rd West side
- Stop 28 Main North Rd West side
- Stop 29 Main North Rd West side
- Stop 30 Main North Rd West side
- Stop 31 Main North Rd West side
- Stop 32 Main North Rd West side
- Stop 33A Mawson Lakes Blvd South West side
- Stop 33B Mawson Lakes Blvd West side
- Stop 33C Mawson Lakes Blvd West side
- Stop 33D Mawson Lakes Blvd South side
- Stop 33E Mawson Lakes Blvd West side
- Stop 33F Mawson Lakes Blvd North side
- Zone A Main St West side
- Stop 34L Main St West side
- Zone D Mawson Interchange



222 bus time schedules and route maps are available in an offline PDF at moovitapp.com. Use the <u>Moovit App</u> to see live bus times, train schedule or subway schedule, and step-by-step directions for all public transit in Adelaide.

<u>About Moovit</u> • <u>MaaS Solutions</u> • <u>Supported Countries</u> • <u>Mooviter Community</u>

**Check Live Arrival Times** 



© 2023 Moovit - All Rights Reserved